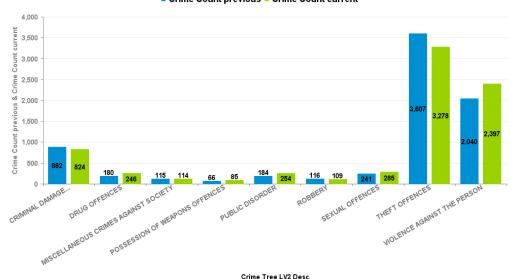
## **KETTERING BOROUGH**

### Current 12 Months 2017-09 2018-08

### Previous 12 Months 2016-09 2017-08

Crime Group	Current 12 mths	Previous 12 mths	+/- Crime	% Change	Number of resolved Crimes	Resolved Rate (past 12mths)
CRIMINAL DAMAGE & ARSON	824	882	-58	-6.58%	115	13.96%
DRUG OFFENCES	246	180	66	36.67%	171	69.51%
MISCELLANEOUS CRIMES AGAINST SOCIETY	114	115	-1	-0.87%	23	20.18%
POSSESSION OF WEAPONS OFFENCES	85	66	19	28.79%	36	42.35%
PUBLIC DISORDER	254	184	70	38.04%	76	29.92%
ROBBERY	109	116	-7	-6.03%	28	25.69%
SEXUAL OFFENCES	285	241	44	18.26%	30	10.53%
THEFT OFFENCES	3278	3607	-329	-9.12%	323	9.85%
VIOLENCE AGAINST THE PERSON	2397	2040	357	17.50%	467	19.48%



All Crime Crime Count previous - Crime Count current

Crime Tree LV2 Desc

### Crime Reports by CSP Sector and Ward

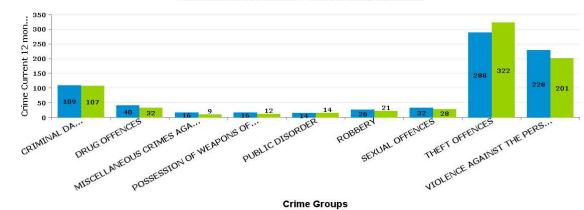
# **KETTERING TOWN**

## ALL SAINTS

Crime Group	Current 12 mths	Previous 12 mths	+/- Crime	% Change	Number of resolved Crimes	Resolved Rate (past 12mths)
CRIMINAL DAMAGE & ARSON	109	107	2	1.87%	10	9.17%
DRUG OFFENCES	40	32	8	25.00%	29	72.50%
MISCELLANEOUS CRIMES AGAINST SOCIETY	16	9	7	77.78%	1	6.25%
POSSESSION OF WEAPONS OFFENCES	16	12	4	33.33%	9	56.25%
PUBLIC DISORDER	14	14	0	0.00%	6	42.86%
ROBBERY	26	21	5	23.81%	6	23.08%
SEXUAL OFFENCES	32	28	4	14.29%	5	15.63%
THEFT OFFENCES	288	322	-34	-10.56%	26	9.03%
VIOLENCE AGAINST THE PERSON	228	201	27	13.43%	41	17.98%

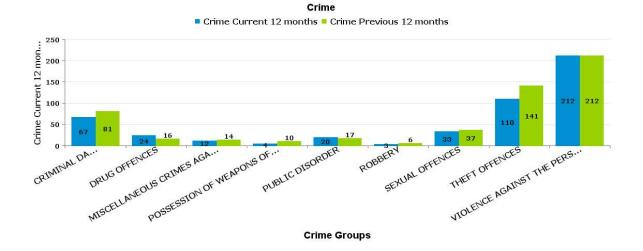
Crime

Crime Current 12 months Crime Previous 12 months



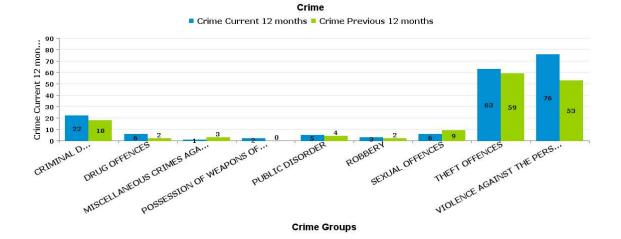
### AVONDALE GRANGE

Crime Group	Current 12 mths	Previous 12 mths	+/- Crime	% Change	Number of resolved Crimes	Resolved Rate (past 12mths)
CRIMINAL DAMAGE & ARSON	67	81	-14	-17.28%	8	11.94%
DRUG OFFENCES	24	16	8	50.00%	15	62.50%
MISCELLANEOUS CRIMES AGAINST SOCIETY	12	14	-2	-14.29%	2	16.67%
POSSESSION OF WEAPONS OFFENCES	4	10	-6	-60.00%	2	50.00%
PUBLIC DISORDER	20	17	3	17.65%	4	20.00%
ROBBERY	3	6	-3	-50.00%	1	33.33%
SEXUAL OFFENCES	33	37	-4	-10.81%	2	6.06%
THEFT OFFENCES	110	141	-31	-21.99%	13	11.82%
VIOLENCE AGAINST THE PERSON	212	212	0	0.00%	32	15.09%



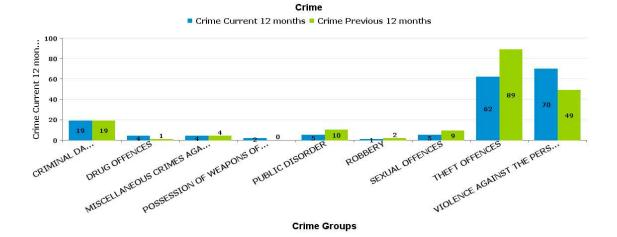
### BRAMBLESIDE

Crime Group	Current 12 mths	Previous 12 mths	+/- Crime	% Change	Number of resolved Crimes	Resolved Rate (past 12mths)
CRIMINAL DAMAGE & ARSON	22	18	4	22.22%	1	4.55%
DRUG OFFENCES	6	2	4	200.00%	5	83.33%
MISCELLANEOUS CRIMES AGAINST SOCIETY	1	3	-2	-66.67%		
POSSESSION OF WEAPONS OFFENCES	2	0	2	-100.00%	1	50.00%
PUBLIC DISORDER	5	4	1	25.00%		
ROBBERY	3	2	1	50.00%	1	33.33%
SEXUAL OFFENCES	6	9	-3	-33.33%	1	16.67%
THEFT OFFENCES	63	59	4	6.78%		
VIOLENCE AGAINST THE PERSON	76	53	23	43.40%	16	21.05%



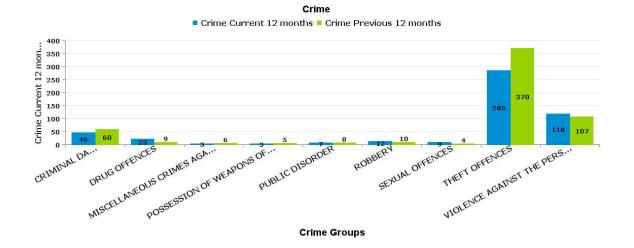
### ISE LODGE

Crime Group	Current 12 mths	Previous 12 mths	+/- Crime	% Change	Number of resolved Crimes	Resolved Rate (past 12mths)
CRIMINAL DAMAGE & ARSON	19	19	0	0.00%	5	26.32%
DRUG OFFENCES	4	1	3	300.00%	2	50.00%
MISCELLANEOUS CRIMES AGAINST SOCIETY	4	4	0	0.00%	2	50.00%
POSSESSION OF WEAPONS OFFENCES	2	0	2	-100.00%	1	50.00%
PUBLIC DISORDER	5	10	-5	-50.00%	3	60.00%
ROBBERY	1	2	-1	-50.00%		
SEXUAL OFFENCES	5	9	-4	-44.44%		
THEFT OFFENCES	62	89	-27	-30.34%	14	22.58%
VIOLENCE AGAINST THE PERSON	70	49	21	42.86%	22	31.43%



### NORTHFIELD

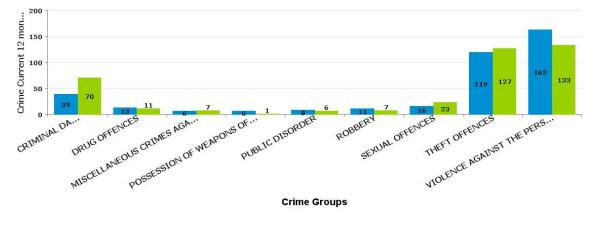
Crime Group	Current 12 mths	Previous 12 mths	+/- Crime	% Change	Number of resolved Crimes	Resolved Rate (past 12mths)
CRIMINAL DAMAGE & ARSON	46	60	-14	-23.33%	7	15.22%
DRUG OFFENCES	23	9	14	155.56%	15	65.22%
MISCELLANEOUS CRIMES AGAINST SOCIETY	3	6	-3	-50.00%	1	33.33%
POSSESSION OF WEAPONS OFFENCES	3	5	-2	-40.00%	2	66.67%
PUBLIC DISORDER	7	8	-1	-12.50%	1	14.29%
ROBBERY	12	10	2	20.00%	4	33.33%
SEXUAL OFFENCES	9	4	5	125.00%		
THEFT OFFENCES	285	370	-85	-22.97%	41	14.39%
VIOLENCE AGAINST THE PERSON	118	107	11	10.28%	35	29.66%



### **PIPERS HILL**

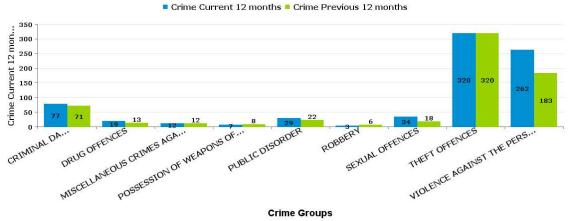
Crime Group	Current 12 mths	Previous 12 mths	+/- Crime	% Change	Number of resolved Crimes	Resolved Rate (past 12mths)
CRIMINAL DAMAGE & ARSON	39	70	-31	-44.29%	6	15.38%
DRUG OFFENCES	13	11	2	18.18%	8	61.54%
MISCELLANEOUS CRIMES AGAINST SOCIETY	6	7	-1	-14.29%	2	33.33%
POSSESSION OF WEAPONS OFFENCES	6	1	5	500.00%	2	33.33%
PUBLIC DISORDER	8	6	2	33.33%	2	25.00%
ROBBERY	11	7	4	57.14%	4	36.36%
SEXUAL OFFENCES	16	23	-7	-30.43%	1	6.25%
THEFT OFFENCES	119	127	-8	-6.30%	12	10.08%
VIOLENCE AGAINST THE PERSON	163	133	30	22.56%	16	9.82%





### ST MICHAELS AND WICKSTEED

Crime Group	Current 12 mths	Previous 12 mths	+/- Crime	% Change	Number of resolved Crimes	Resolved Rate (past 12mths)
CRIMINAL DAMAGE & ARSON	77	71	6	8.45%	6	7.79%
DRUG OFFENCES	19	13	6	46.15%	13	68.42%
MISCELLANEOUS CRIMES AGAINST SOCIETY	12	12	0	0.00%	5	41.67%
POSSESSION OF WEAPONS OFFENCES	7	8	-1	-12.50%	1	14.29%
PUBLIC DISORDER	29	22	7	31.82%	8	27.59%
ROBBERY	3	6	-3	-50.00%		
SEXUAL OFFENCES	34	18	16	88.89%	4	11.76%
THEFT OFFENCES	320	320	0	0.00%	23	7.19%
VIOLENCE AGAINST THE PERSON	262	183	79	43.17%	46	17.56%

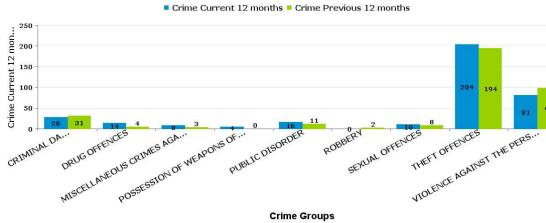


Crime

**Crime Groups** 

### **ST PETERS**

Crime Group	Current 12 mths	Previous 12 mths	+/- Crime	% Change	Number of resolved Crimes	Resolved Rate (past 12mths)
CRIMINAL DAMAGE & ARSON	28	31	-3	-9.68%	6	21.43%
DRUG OFFENCES	14	4	10	250.00%	7	50.00%
MISCELLANEOUS CRIMES AGAINST SOCIETY	8	3	5	166.67%	1	12.50%
POSSESSION OF WEAPONS OFFENCES	4	0	4	-100.00%	1	25.00%
PUBLIC DISORDER	16	11	5	45.45%	5	31.25%
ROBBERY	0	2	-2	-100.00%	2	
SEXUAL OFFENCES	10	8	2	25.00%	4	40.00%
THEFT OFFENCES	204	194	10	5.15%	15	7.35%
VIOLENCE AGAINST THE PERSON	81	98	-17	-17.35%	31	38.27%







98

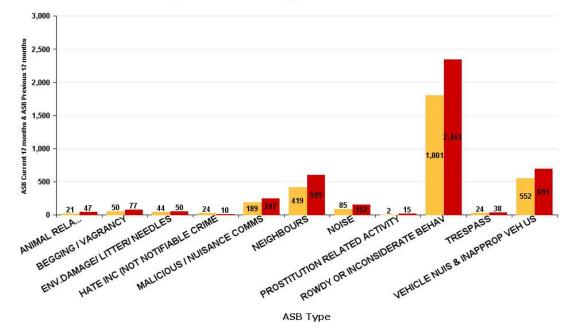
## ASB Reports by CSP Sector and Ward

#### ASB Type Current 12 Previous 12 +/- Crime % Change mths mths 21 47 -26 -55.32% ANIMAL RELATED INC ANTI-SOCIAL 50 77 -27 -35.06% BEGGING / VAGRANCY 44 50 -6 -12.00% ENV.DAMAGE/ LITTER/ NEEDLES 10 140.00% 24 14 HATE INC (NOT NOTIFIABLE CRIME 189 247 -58 -23.48% MALICIOUS / NUISANCE COMMS -180 -30.05% 419 599 NEIGHBOURS -44.08% 85 152 -67 NOISE 2 15 -13 -86.67% PROSTITUTION RELATED ACTIVITY 1801 2343 -542 -23.13% ROWDY OR INCONSIDERATE BEHAV -36.84% 38 24 -14 TRESPASS 552 691 -139 -20.12% VEHICLE NUIS & INAPPROP VEH US 3211 4269 -1058 -24.78% Sum:

## **KETTERING BOROUGH ASB**

ASB

ASB Current 12 months ASB Previous 12 months



ASB Reports by CSP Sector and Ward

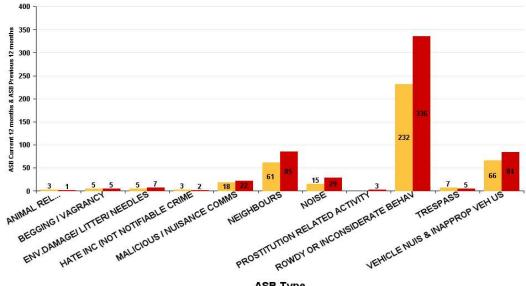
## **KETTERING TOWN ASB**

### **All Saints**

ASB Type	Current 12 Months 2017- 09 2018-08	12 Months 2016-09 2017-08	+/- Crime	% Change
ANIMAL RELATED INC ANTI-SOCIAL	3	1	2	200.00%
BEGGING / VAGRANCY	5	5	0	0.00%
ENV.DAMAGE/ LITTER/ NEEDLES	5	7	-2	-28.57%
HATE INC (NOT NOTIFIABLE CRIME	3	2	1	50.00%
MALICIOUS / NUISANCE COMMS	18	22	-4	-18.18%
NEIGHBOURS	61	85	-24	-28.24%
NOISE	15	29	-14	-48.28%
PROSTITUTION RELATED ACTIVITY		3	-3	-100.00%
ROWDY OR INCONSIDERATE BEHAV	232	336	-104	-30.95%
TRESPASS	7	5	2	40.00%
VEHICLE NUIS & INAPPROP VEH US	66	84	-18	-21.43%
Sum:	415	579	-164	-28.32%

ASB

ASB Current 12 months ASB Previous 12 months

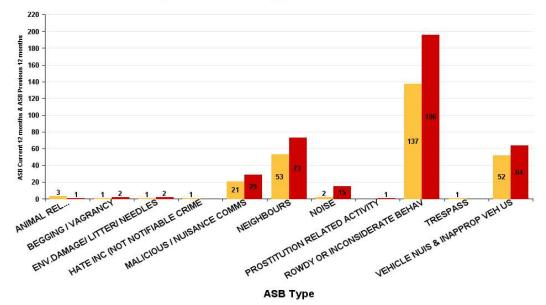


ASB Type

### **Avondale Grange**

ASB Type	Current 12 Months 2017- 09 2018-08	12 Months 2016-09 2017-08	+/- Crime	% Change
ANIMAL RELATED INC ANTI-SOCIAL	3	1	2	200.00%
BEGGING / VAGRANCY	1	2	-1	-50.00%
ENV.DAMAGE/ LITTER/ NEEDLES	1	2	-1	-50.00%
HATE INC (NOT NOTIFIABLE CRIME	1		1	-100.00%
MALICIOUS / NUISANCE COMMS	21	29	-8	-27.59%
NEIGHBOURS	53	73	-20	-27.40%
NOISE	2	15	-13	-86.67%
PROSTITUTION RELATED ACTIVITY		1	-1	-100.00%
ROWDY OR INCONSIDERATE BEHAV	137	196	-59	-30.10%
TRESPASS	1		1	-100.00%
VEHICLE NUIS & INAPPROP VEH US	52	64	-12	-18.75%
Sum:	272	383	-111	-28.98%

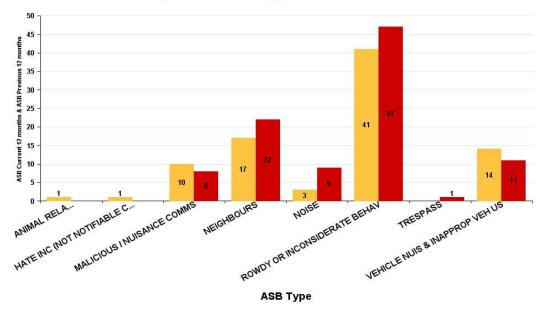
ASB



### Brambleside

ASB Type	Current 12 Months 2017- 09 2018-08	12 Months 2016-09 2017-08		% Change
ANIMAL RELATED INC ANTI-SOCIAL	1		1	-100.00%
HATE INC (NOT NOTIFIABLE CRIME	1		1	-100.00%
MALICIOUS / NUISANCE COMMS	10	8	2	25.00%
NEIGHBOURS	17	22	-5	-22.73%
NOISE	3	9	-6	-66.67%
ROWDY OR INCONSIDERATE BEHAV	41	47	-6	-12.77%
TRESPASS		1	-1	-100.00%
VEHICLE NUIS & INAPPROP VEH US	14	11	3	27.27%
Sum:	87	98	-11	-11.22%

ASB

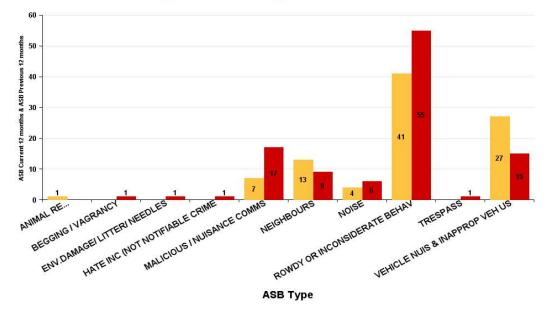


### Ise Lodge

ASB Type	Current 12 Months 2017- 09 2018-08	12 Months 2016-09 2017-08	+/- Crime	% Change
ANIMAL RELATED INC ANTI-SOCIAL	1		1	-100.00%
BEGGING / VAGRANCY		1	-1	-100.00%
ENV.DAMAGE/ LITTER/ NEEDLES		1	-1	-100.00%
HATE INC (NOT NOTIFIABLE CRIME		1	-1	-100.00%
MALICIOUS / NUISANCE COMMS	7	17	-10	-58.82%
NEIGHBOURS	13	9	4	44.44%
NOISE	4	6	-2	-33.33%
ROWDY OR INCONSIDERATE BEHAV	41	55	-14	-25.45%
TRESPASS		1	-1	-100.00%
VEHICLE NUIS & INAPPROP VEH US	27	15	12	80.00%
Sum:	93	106	-13	-12.26%

ASB

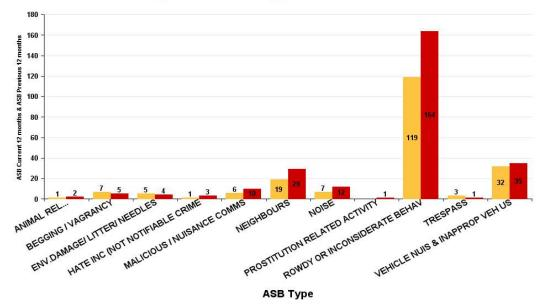
ASB Current 12 months ASB Previous 12 months



### Northfield

ASB Type	Current 12 Months 2017- 09 2018-08	12 Months 2016-09 2017-08	+/- Crime	% Change
ANIMAL RELATED INC ANTI-SOCIAL	1	2	-1	-50.00%
BEGGING / VAGRANCY	7	5	2	40.00%
ENV.DAMAGE/ LITTER/ NEEDLES	5	4	1	25.00%
HATE INC (NOT NOTIFIABLE CRIME	1	3	-2	-66.67%
MALICIOUS / NUISANCE COMMS	6	10	-4	-40.00%
NEIGHBOURS	19	29	-10	-34.48%
NOISE	7	12	-5	-41.67%
PROSTITUTION RELATED ACTIVITY		1	-1	-100.00%
ROWDY OR INCONSIDERATE BEHAV	119	164	-45	-27.44%
TRESPASS	3	1	2	200.00%
VEHICLE NUIS & INAPPROP VEH US	32	35	-3	-8.57%
Sum:	200	266	-66	-24.81%

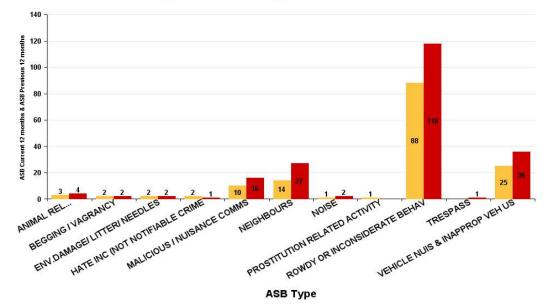
ASB



### **Pipers Hill**

ASB Type	Current 12 Months 2017- 09 2018-08	12 Months 2016-09 2017-08	+/- Crime	% Change
ANIMAL RELATED INC ANTI-SOCIAL	3	4	-1	-25.00%
BEGGING / VAGRANCY	2	2	0	0.00%
ENV.DAMAGE/ LITTER/ NEEDLES	2	2	0	0.00%
HATE INC (NOT NOTIFIABLE CRIME	2	1	1	100.00%
MALICIOUS / NUISANCE COMMS	10	16	-6	-37.50%
NEIGHBOURS	14	27	-13	-48.15%
NOISE	1	2	-1	-50.00%
PROSTITUTION RELATED ACTIVITY	1		1	-100.00%
ROWDY OR INCONSIDERATE BEHAV	88	118	-30	-25.42%
TRESPASS		1	-1	-100.00%
VEHICLE NUIS & INAPPROP VEH US	25	36	-11	-30.56%
Sum:	148	209	-61	-29.19%

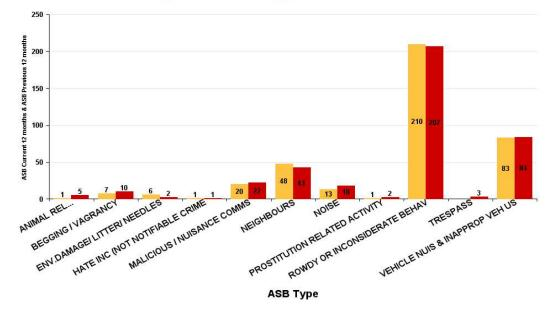
ASB



ASB Type	Current 12 Months 2017- 09 2018-08	12 Months 2016-09 2017-08	+/- Crime	% Change
ANIMAL RELATED INC ANTI-SOCIAL	1	5	-4	-80.00%
BEGGING / VAGRANCY	7	10	-3	-30.00%
ENV.DAMAGE/ LITTER/ NEEDLES	6	2	4	200.00%
HATE INC (NOT NOTIFIABLE CRIME	1	1	0	0.00%
MALICIOUS / NUISANCE COMMS	20	22	-2	-9.09%
NEIGHBOURS	48	43	5	11.63%
NOISE	13	18	-5	-27.78%
PROSTITUTION RELATED ACTIVITY	1	2	-1	-50.00%
ROWDY OR INCONSIDERATE BEHAV	210	207	3	1.45%
TRESPASS		3	-3	-100.00%
VEHICLE NUIS & INAPPROP VEH US	83	84	-1	-1.19%
Sum:	390	397	-7	-1.76%

### St Michaels and Wicksteed

ASB

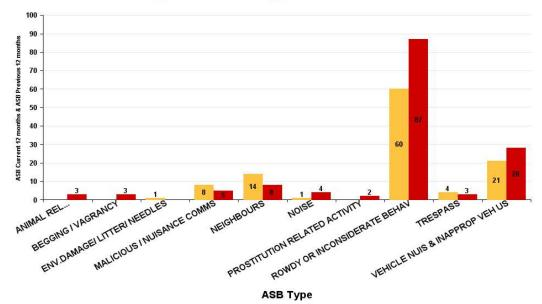


### **St Peters**

ASB Type	Current 12 Months 2017- 09 2018-08	12 Months 2016-09 2017-08	+/- Crime	% Change
ANIMAL RELATED INC ANTI-SOCIAL		3	-3	-100.00%
BEGGING / VAGRANCY		3	-3	-100.00%
ENV.DAMAGE/ LITTER/ NEEDLES	1		1	-100.00%
MALICIOUS / NUISANCE COMMS	8	5	3	60.00%
NEIGHBOURS	14	8	6	75.00%
NOISE	1	4	-3	-75.00%
PROSTITUTION RELATED ACTIVITY		2	-2	-100.00%
ROWDY OR INCONSIDERATE BEHAV	60	87	-27	-31.03%
TRESPASS	4	3	1	33.33%
VEHICLE NUIS & INAPPROP VEH US	21	28	-7	-25.00%
Sum:	109	143	-34	-23.78%

ASB

ASB Current 12 months ASB Previous 12 months



### William Knibb

ASB Type	Current 12 Months 2017- 09 2018-08	12 Months 2016-09 2017-08	+/- Crime	% Change
ANIMAL RELATED INC ANTI-SOCIAL	1	3	-2	-66.67%
BEGGING / VAGRANCY	27	46	-19	-41.30%
ENV.DAMAGE/ LITTER/ NEEDLES	15	13	2	15.38%
HATE INC (NOT NOTIFIABLE CRIME	9	2	7	350.00%
MALICIOUS / NUISANCE COMMS	18	26	-8	-30.77%
NEIGHBOURS	43	104	-61	-58.65%
NOISE	17	33	-16	-48.48%
PROSTITUTION RELATED ACTIVITY		3	-3	-100.00%
ROWDY OR INCONSIDERATE BEHAV	403	632	-229	-36.23%
TRESPASS	3	11	-8	-72.73%
VEHICLE NUIS & INAPPROP VEH US	49	66	-17	-25.76%
Sum:	585	939	-354	-37.70%

ASB

