Previous 12 Months 2016-06 2017-05

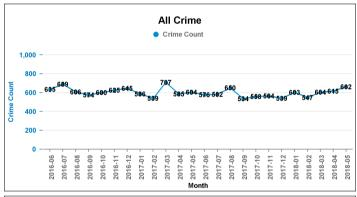
KETTERING

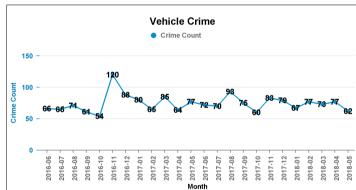
Current 12 Months 2017-06 2018-05

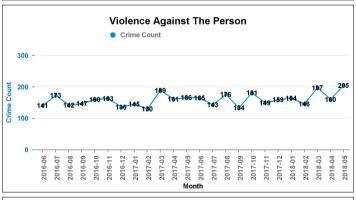
Previous 12 Months 2016-06 2017-05

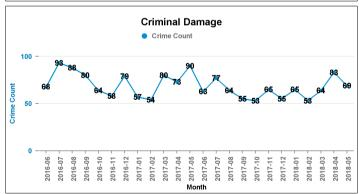
Crime Group	Current 12 mths	Previous 12 mths	+/- Crime	% Change	Number resolve Crime
CRIMINAL DAMAGE & ARSON	797	925	-128	-13.84%	118
DRUG OFFENCES	207	203	4	1.97%	151
MISCELLANEOUS CRIMES AGAINST SOCIETY	110	107	3	2.80%	28
POSSESSION OF WEAPONS OFFENCES	67	70	-3	-4.29%	35
PUBLIC DISORDER	223	161	62	38.51%	70
ROBBERY	87	117	-30	-25.64%	31
SEXUAL OFFENCES	259	231	28	12.12%	26
THEFT OFFENCES	3,305	3,728	-423	-11.35%	338
VIOLENCE AGAINST THE PERSON	2,212	2,004	208	10.38%	462

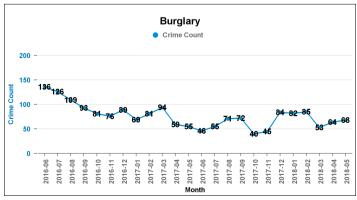
Number of resolved	Resolved Rate (past 12mths)
118	14.81%
151	72.95%
28	25.45%
35	52.24%
70	31.39%
31	35.63%
26	10.04%
338	10.23%
462	20.89%







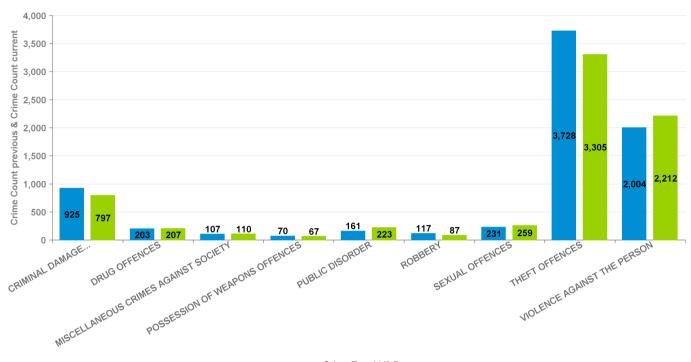






Previous 12 Months 2016-06 2017-05

All Crime ■ Crime Count previous ■ Crime Count current



Crime Tree LV2 Desc

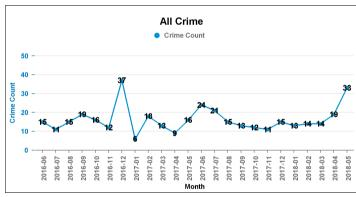
Kettering A6 Towns

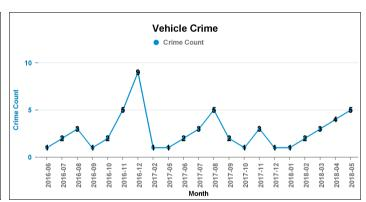
KETTERING

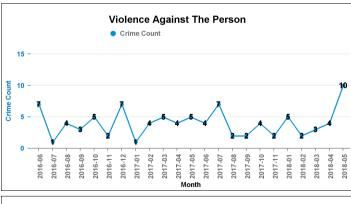
BARTON

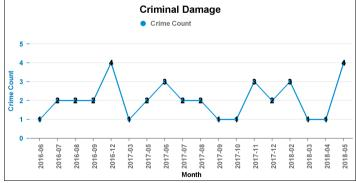
Crime Group	Current 12 mths	Previous12 mths	+/- Crime	% Change
CRIMINAL DAMAGE & ARSON	23	16	7	43.75%
DRUG OFFENCES	3	3	0	0.00%
MISCELLANEOUS CRIMES AGAINST SOCIETY	4	0	4	-100.00%
POSSESSION OF WEAPONS OFFENCES	5	1	4	400.00%
PUBLIC DISORDER	9	2	7	350.00%
ROBBERY	1	5	-4	-80.00%
SEXUAL OFFENCES	9	6	3	50.00%
THEFT OFFENCES	105	106	-1	-0.94%
VIOLENCE AGAINST THE PERSON	51	57	-6	-10.53%

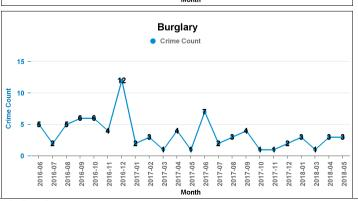
Number of resolved Crimes	Resolved Rate (past 12mths)
2	8.70%
3	100.00%
2	40.00%
3	300.00%
1	11.11%
7	6.67%
13	25.49%

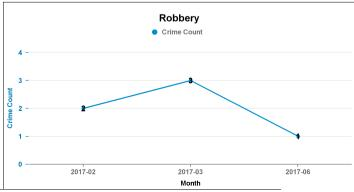




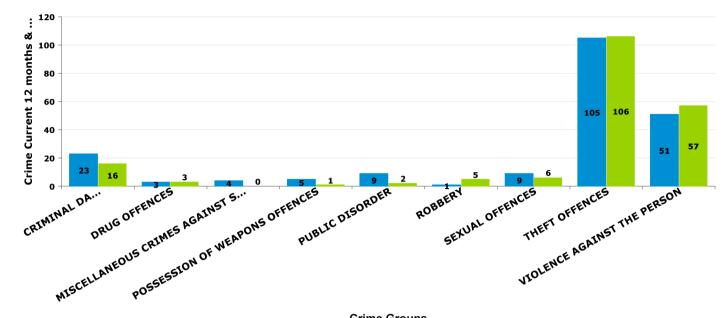












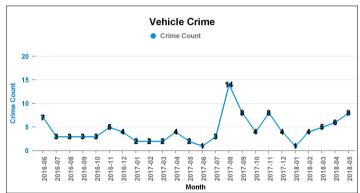
Crime Groups

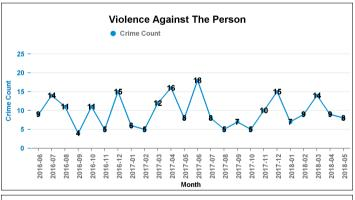
BURTON LATIMER

Crime Group	Current 12 mths	Previous12 mths	+/- Crime	% Change
CRIMINAL DAMAGE & ARSON	61	62	-1	-1.61%
DRUG OFFENCES	4	4	0	0.00%
MISCELLANEOUS CRIMES AGAINST SOCIETY	3	5	-2	-40.00%
POSSESSION OF WEAPONS OFFENCES	3	0	3	-100.00%
PUBLIC DISORDER	6	4	2	50.00%
ROBBERY	1	5	-4	-80.00%
SEXUAL OFFENCES	15	9	6	66.67%
THEFT OFFENCES	165	203	-38	-18.72%
VIOLENCE AGAINST THE PERSON	138	133	5	3.76%

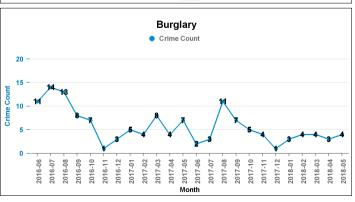
Number of resolved Crimes	Resolved Rate (past 12mths)
6	9.84%
3	75.00%
1	33.33%
1	16.67%
1	100.00%
20	12.12%
23	16.67%

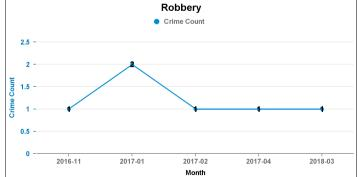




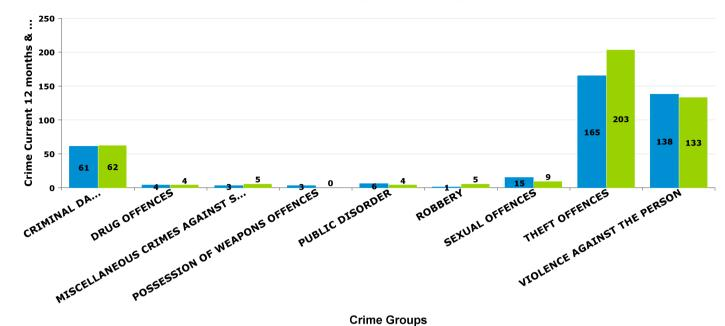








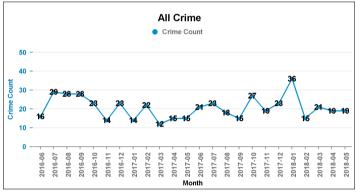
■ Crime Current 12 months Crime Previous 12 months

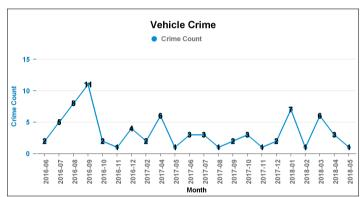


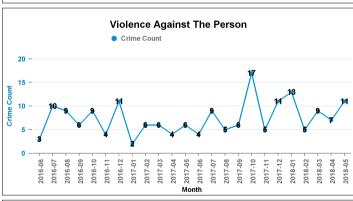
DESBOROUGH LOATLAND

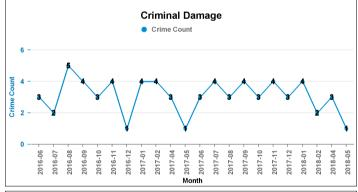
Crime Group	Current 12 mths	Previous12 mths	+/- Crime	% Change
CRIMINAL DAMAGE & ARSON	36	36	0	0.00%
DRUG OFFENCES	5	2	3	150.00%
MISCELLANEOUS CRIMES AGAINST SOCIETY	8	6	2	33.33%
POSSESSION OF WEAPONS OFFENCES	0	2	-2	-100.00%
PUBLIC DISORDER	5	4	1	25.00%
ROBBERY	3	4	-1	-25.00%
SEXUAL OFFENCES	12	4	8	200.00%
THEFT OFFENCES	85	105	-20	-19.05%
VIOLENCE AGAINST THE PERSON	109	81	28	34.57%

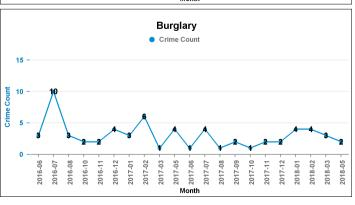
Resolved Rate (past 12mths)
2.78%
40.00%
12.50%
40.00%
8.33%
23.85%

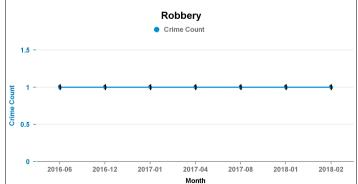




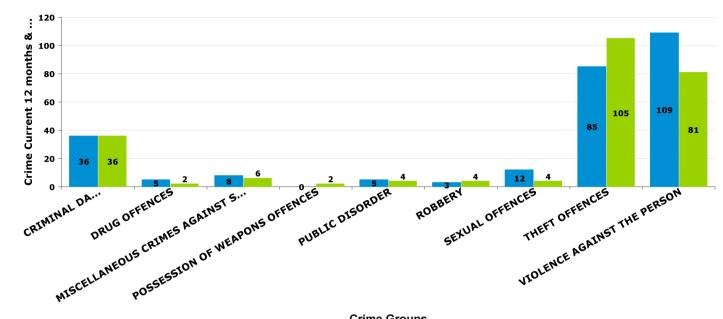








■ Crime Current 12 months Crime Previous 12 months



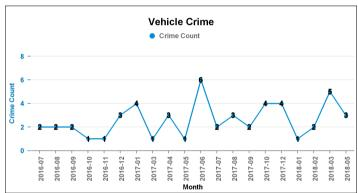
Crime Groups

DESBOROUGH ST GILES

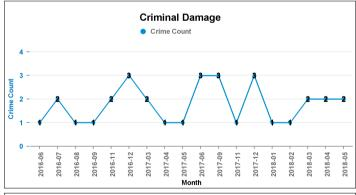
Crime Group	Current 12 mths	Previous12 mths	+/- Crime	% Change
CRIMINAL DAMAGE & ARSON	21	16	5	31.25%
DRUG OFFENCES	1	0	1	-100.00%
MISCELLANEOUS CRIMES AGAINST SOCIETY	4	1	3	300.00%
POSSESSION OF WEAPONS OFFENCES	1	0	1	-100.00%
PUBLIC DISORDER	2	5	-3	-60.00%
ROBBERY	2	2	0	0.00%
SEXUAL OFFENCES	19	12	7	58.33%
THEFT OFFENCES	80	63	17	26.98%
VIOLENCE AGAINST THE PERSON	54	47	7	14.89%

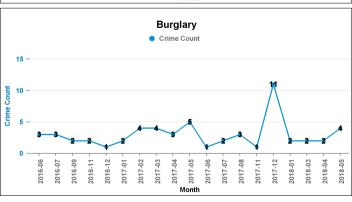
Resolved Rate (past
4.76%
100.00%
25.00%
50.00%
50.00%
15.79%
16.67%

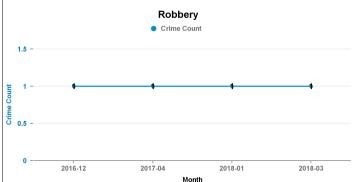




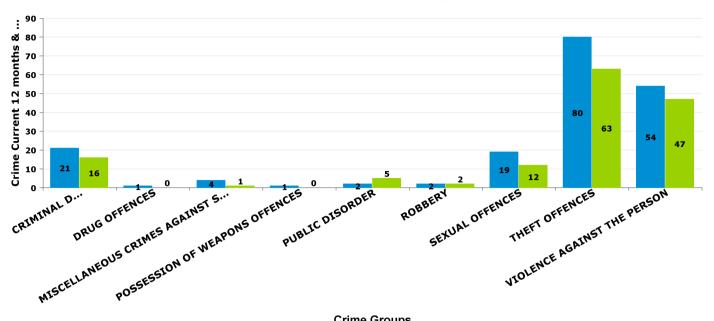








■ Crime Current 12 months Crime Previous 12 months

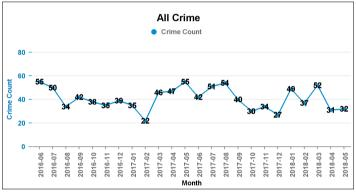


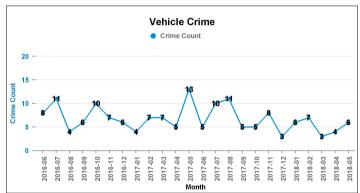
Crime Groups

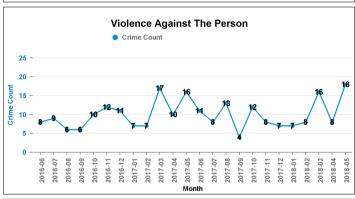
ROTHWELL

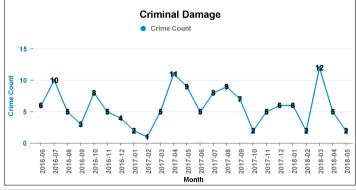
Crime Group	Current 12 mths	Previous12 mths	+/- Crime	% Change
CRIMINAL DAMAGE & ARSON	71	70	1	1.43%
DRUG OFFENCES	8	14	-6	-42.86%
MISCELLANEOUS CRIMES AGAINST SOCIETY	6	8	-2	-25.00%
POSSESSION OF WEAPONS OFFENCES	3	4	-1	-25.00%
PUBLIC DISORDER	16	6	10	166.67%
ROBBERY	3	4	-1	-25.00%
SEXUAL OFFENCES	18	12	6	50.00%
THEFT OFFENCES	234	261	-27	-10.34%
VIOLENCE AGAINST THE PERSON	140	130	10	7.69%

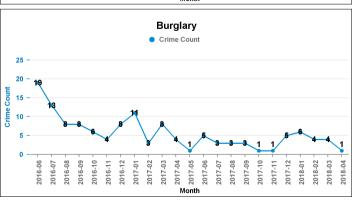
Number of resolved Crimes	Resolved Rate (past 12mths)
9	12.68%
5	62.50%
2	33.33%
1	33.33%
2	12.50%
1	5.56%
8	3.42%
23	16.43%
-	

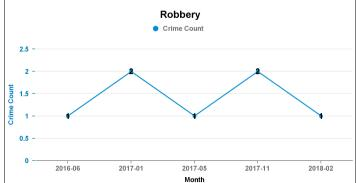




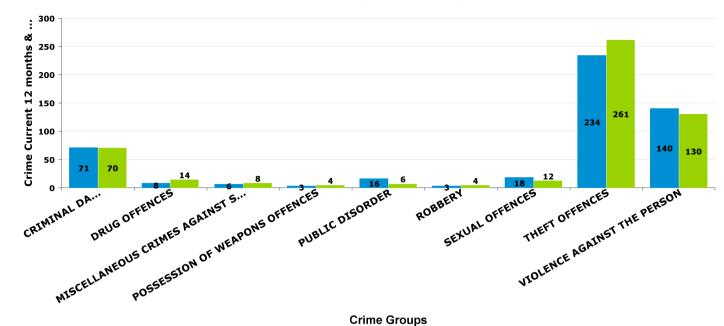








■ Crime Current 12 months Crime Previous 12 months



Webi 4.1 Report

ASB Reports by CSP Sector and Ward

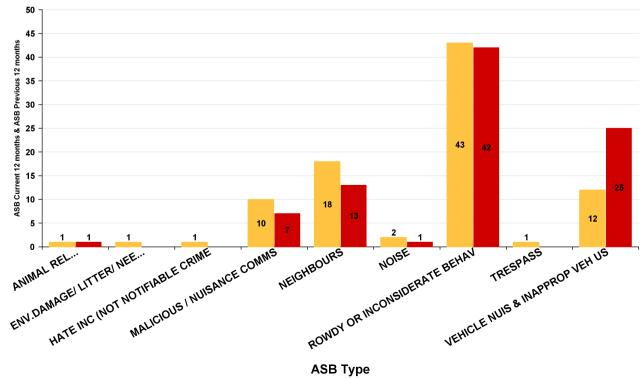
Kettering A6 Towns ASB

KETTERING

Barton

ASB Type	Current 12 mths	Previous 12 mths	+/- Crime	% Change
ANIMAL RELATED INC ANTI-SOCIAL	1	1	0	0.00%
ENV.DAMAGE/ LITTER/ NEEDLES	1		1	-100.00%
HATE INC (NOT NOTIFIABLE CRIME	1		1	-100.00%
MALICIOUS / NUISANCE COMMS	10	7	3	42.86%
NEIGHBOURS	18	13	5	38.46%
NOISE	2	1	1	100.00%
ROWDY OR INCONSIDERATE BEHAV	43	42	1	2.38%
TRESPASS	1		1	-100.00%
VEHICLE NUIS & INAPPROP VEH US	12	25	-13	-52.00%
Sum:	89	89	0	0.00%

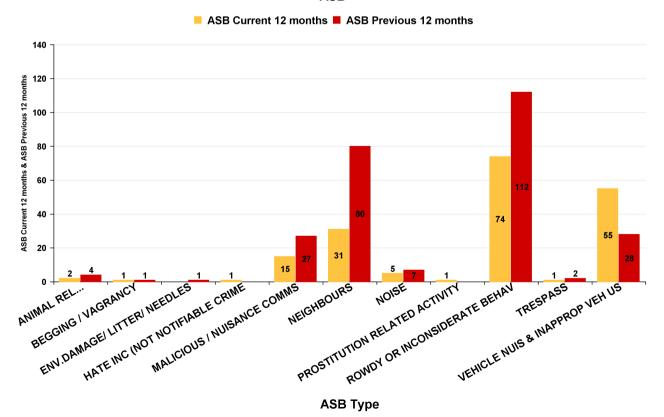




Burton Latimer

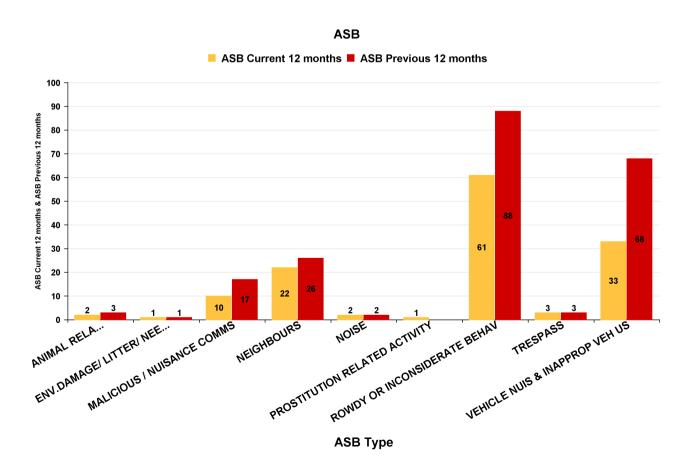
ASB Type	Current 12 mths	Previous 12 mths	+/- Crime	% Change
ANIMAL RELATED INC ANTI-SOCIAL	2	4	-2	-50.00%
BEGGING / VAGRANCY	1	1	0	0.00%
ENV.DAMAGE/ LITTER/ NEEDLES		1	-1	-100.00%
HATE INC (NOT NOTIFIABLE CRIME	1		1	-100.00%
MALICIOUS / NUISANCE COMMS	15	27	-12	-44.44%
NEIGHBOURS	31	80	-49	-61.25%
NOISE	5	7	-2	-28.57%
PROSTITUTION RELATED ACTIVITY	1		1	-100.00%
ROWDY OR INCONSIDERATE BEHAV	74	112	-38	-33.93%
TRESPASS	1	2	-1	-50.00%
VEHICLE NUIS & INAPPROP VEH US	55	28	27	96.43%
Sum:	186	262	-76	-29.01%





Desborough Loatland

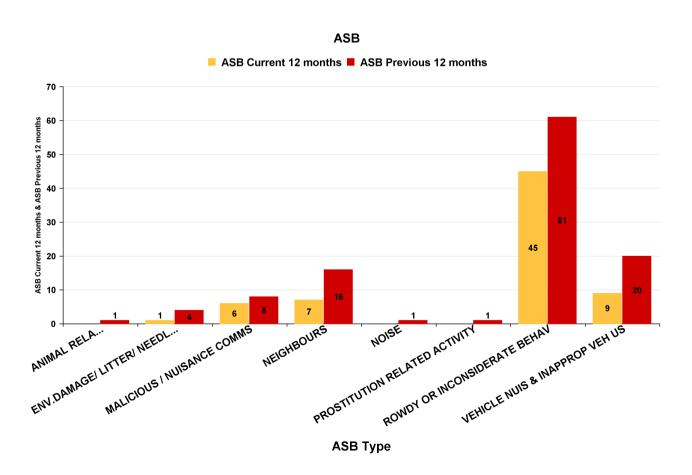
ASB Type	Current 12 mths	Previous 12 mths	+/- Crime	% Change
ANIMAL RELATED INC ANTI-SOCIAL	2	3	-1	-33.33%
ENV.DAMAGE/ LITTER/ NEEDLES	1	1	0	0.00%
MALICIOUS / NUISANCE COMMS	10	17	-7	-41.18%
NEIGHBOURS	22	26	-4	-15.38%
NOISE	2	2	0	0.00%
PROSTITUTION RELATED ACTIVITY	1		1	-100.00%
ROWDY OR INCONSIDERATE BEHAV	61	88	-27	-30.68%
TRESPASS	3	3	0	0.00%
VEHICLE NUIS & INAPPROP VEH US	33	68	-35	-51.47%
Sum:	135	208	-73	-35.10%



Kettering Forum Report
Supplied by Corporate Performance Team ext 343693 or corporateperformance2@northants.pnn.police.uk

Desborough St Giles

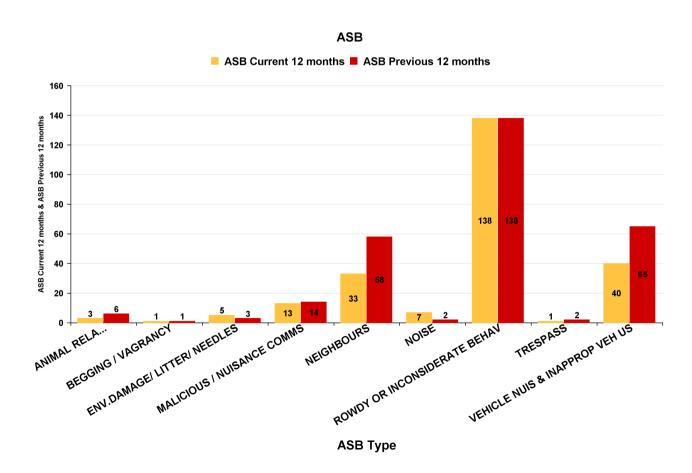
ASB Type	Current 12 mths	Previous 12 mths	+/- Crime	% Change
ANIMAL RELATED INC ANTI-SOCIAL		1	-1	-100.00%
ENV.DAMAGE/ LITTER/ NEEDLES	1	4	-3	-75.00%
MALICIOUS / NUISANCE COMMS	6	8	-2	-25.00%
NEIGHBOURS	7	16	-9	-56.25%
NOISE		1	-1	-100.00%
PROSTITUTION RELATED ACTIVITY		1	-1	-100.00%
ROWDY OR INCONSIDERATE BEHAV	45	61	-16	-26.23%
VEHICLE NUIS & INAPPROP VEH US	9	20	-11	-55.00%
Sum:	68	112	-44	-39.29%



Kettering Forum Report
Supplied by Corporate Performance Team ext 343693 or corporateperformance2@northants.pnn.police.uk

Rothwell

ASB Type	Current 12 mths	Previous 12 mths	+/- Crime	% Change
ANIMAL RELATED INC ANTI-SOCIAL	3	6	-3	-50.00%
BEGGING / VAGRANCY	1	1	0	0.00%
ENV.DAMAGE/ LITTER/ NEEDLES	5	3	2	66.67%
MALICIOUS / NUISANCE COMMS	13	14	-1	-7.14%
NEIGHBOURS	33	58	-25	-43.10%
NOISE	7	2	5	250.00%
ROWDY OR INCONSIDERATE BEHAV	138	138	0	0.00%
TRESPASS	1	2	-1	-50.00%
VEHICLE NUIS & INAPPROP VEH US	40	65	-25	-38.46%
Sum:	241	289	-48	-16.61%



Kettering Forum Report
Supplied by Corporate Performance Team ext 343693 or corporateperformance2@northants.pnn.police.uk