All Crime and ASB Current and Previous 12mths between 2016-06 and 2018-05

Previous 12 Months 2016-06 2017-05

Current 12 Months 2017-06 2018-05

Previous 12 Months 2016-06 2017-05

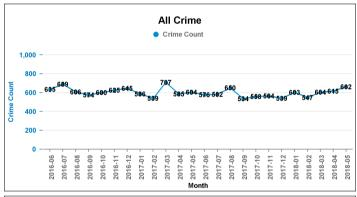
KETTERING

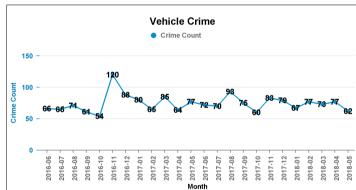
Current 12 Months 2017-06 2018-05

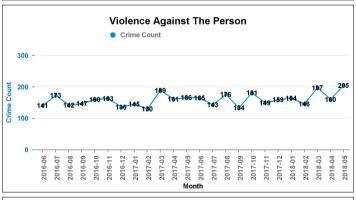
Previous 12 Months 2016-06 2017-05

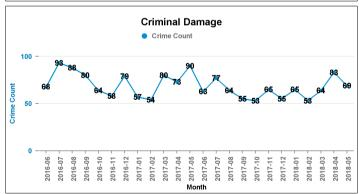
Crime Group	Current 12 mths	Previous 12 mths	+/- Crime	% Change	Number resolve Crime
CRIMINAL DAMAGE & ARSON	797	925	-128	-13.84%	118
DRUG OFFENCES	207	203	4	1.97%	151
MISCELLANEOUS CRIMES AGAINST SOCIETY	110	107	3	2.80%	28
POSSESSION OF WEAPONS OFFENCES	67	70	-3	-4.29%	35
PUBLIC DISORDER	223	161	62	38.51%	70
ROBBERY	87	117	-30	-25.64%	31
SEXUAL OFFENCES	259	231	28	12.12%	26
THEFT OFFENCES	3,305	3,728	-423	-11.35%	338
VIOLENCE AGAINST THE PERSON	2,212	2,004	208	10.38%	462

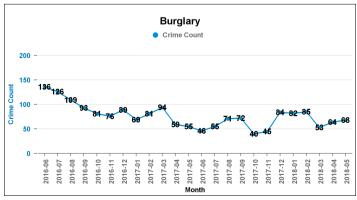
Number of resolved	Resolved Rate (past 12mths)
118	14.81%
151	72.95%
28	25.45%
35	52.24%
70	31.39%
31	35.63%
26	10.04%
338	10.23%
462	20.89%







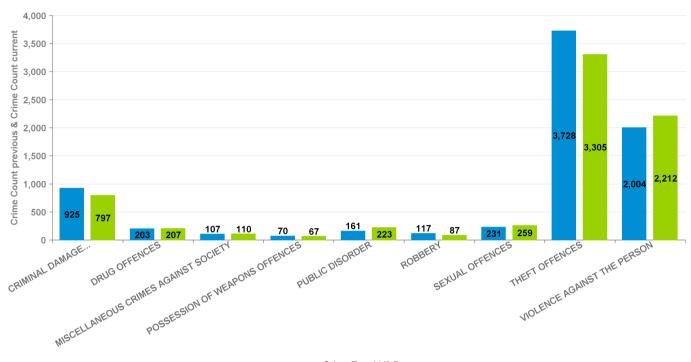






Previous 12 Months 2016-06 2017-05

All Crime ■ Crime Count previous ■ Crime Count current



Crime Tree LV2 Desc

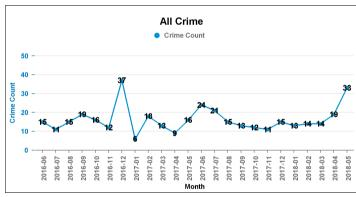
Kettering A6 Towns

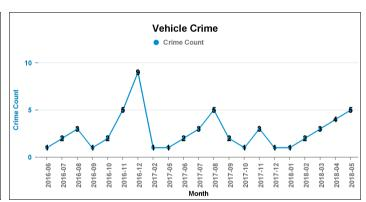
KETTERING

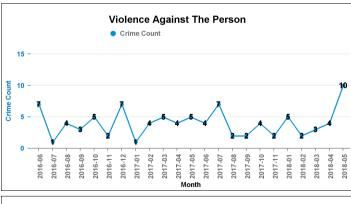
BARTON

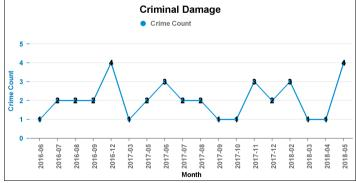
Crime Group	Current 12 mths	Previous12 mths	+/- Crime	% Change
CRIMINAL DAMAGE & ARSON	23	16	7	43.75%
DRUG OFFENCES	3	3	0	0.00%
MISCELLANEOUS CRIMES AGAINST SOCIETY	4	0	4	-100.00%
POSSESSION OF WEAPONS OFFENCES	5	1	4	400.00%
PUBLIC DISORDER	9	2	7	350.00%
ROBBERY	1	5	-4	-80.00%
SEXUAL OFFENCES	9	6	3	50.00%
THEFT OFFENCES	105	106	-1	-0.94%
VIOLENCE AGAINST THE PERSON	51	57	-6	-10.53%

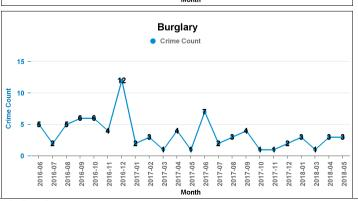
Number of resolved Crimes	Resolved Rate (past 12mths)
2	8.70%
3	100.00%
2	40.00%
3	300.00%
1	11.11%
7	6.67%
13	25.49%

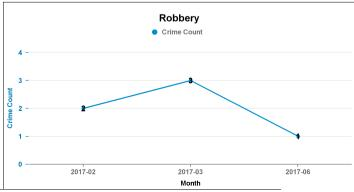




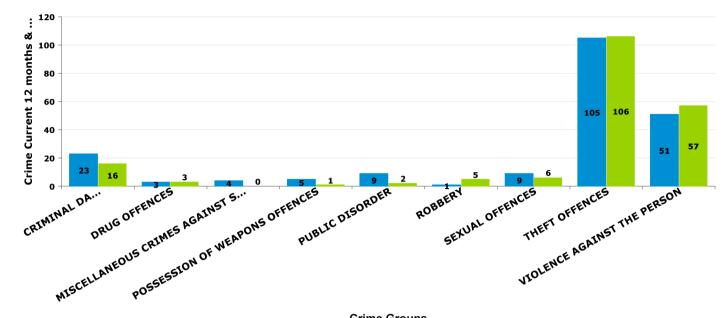












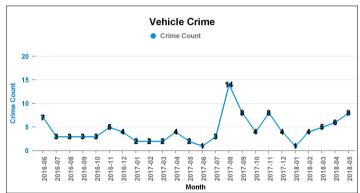
Crime Groups

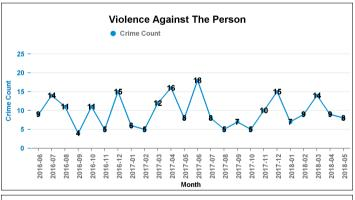
BURTON LATIMER

Crime Group	Current 12 mths	Previous12 mths	+/- Crime	% Change
CRIMINAL DAMAGE & ARSON	61	62	-1	-1.61%
DRUG OFFENCES	4	4	0	0.00%
MISCELLANEOUS CRIMES AGAINST SOCIETY	3	5	-2	-40.00%
POSSESSION OF WEAPONS OFFENCES	3	0	3	-100.00%
PUBLIC DISORDER	6	4	2	50.00%
ROBBERY	1	5	-4	-80.00%
SEXUAL OFFENCES	15	9	6	66.67%
THEFT OFFENCES	165	203	-38	-18.72%
VIOLENCE AGAINST THE PERSON	138	133	5	3.76%

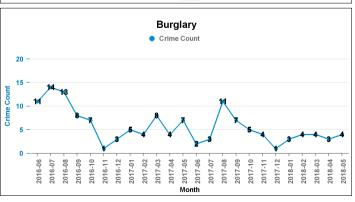
Number of resolved Crimes	Resolved Rate (past 12mths)
6	9.84%
3	75.00%
1	33.33%
1	16.67%
1	100.00%
20	12.12%
23	16.67%

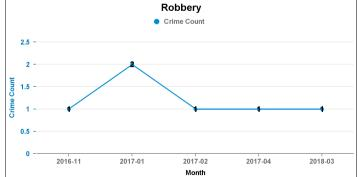




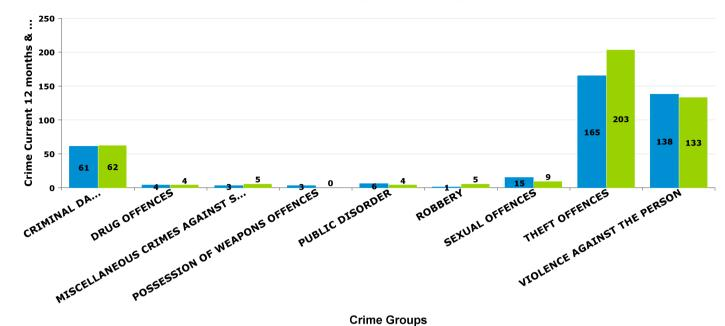








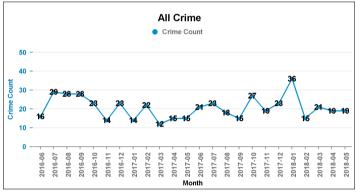
■ Crime Current 12 months Crime Previous 12 months

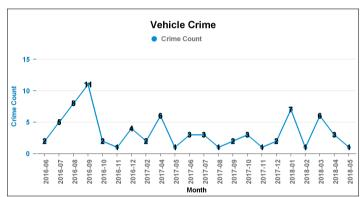


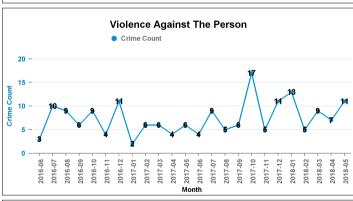
DESBOROUGH LOATLAND

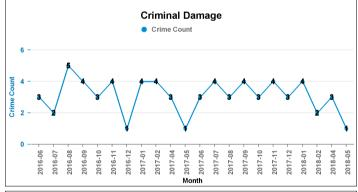
Crime Group	Current 12 mths	Previous12 mths	+/- Crime	% Change
CRIMINAL DAMAGE & ARSON	36	36	0	0.00%
DRUG OFFENCES	5	2	3	150.00%
MISCELLANEOUS CRIMES AGAINST SOCIETY	8	6	2	33.33%
POSSESSION OF WEAPONS OFFENCES	0	2	-2	-100.00%
PUBLIC DISORDER	5	4	1	25.00%
ROBBERY	3	4	-1	-25.00%
SEXUAL OFFENCES	12	4	8	200.00%
THEFT OFFENCES	85	105	-20	-19.05%
VIOLENCE AGAINST THE PERSON	109	81	28	34.57%

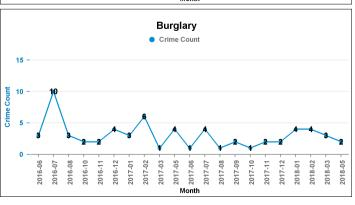
Resolved Rate (past 12mths)
2.78%
40.00%
12.50%
40.00%
8.33%
23.85%

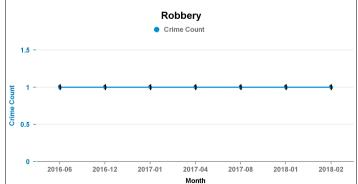




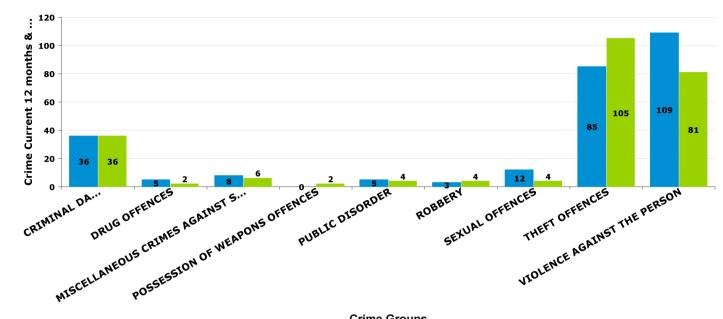








■ Crime Current 12 months Crime Previous 12 months



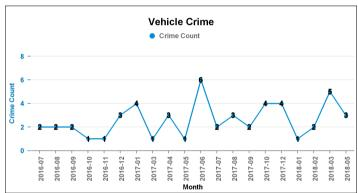
Crime Groups

DESBOROUGH ST GILES

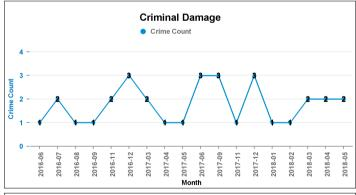
Crime Group	Current 12 mths	Previous12 mths	+/- Crime	% Change
CRIMINAL DAMAGE & ARSON	21	16	5	31.25%
DRUG OFFENCES	1	0	1	-100.00%
MISCELLANEOUS CRIMES AGAINST SOCIETY	4	1	3	300.00%
POSSESSION OF WEAPONS OFFENCES	1	0	1	-100.00%
PUBLIC DISORDER	2	5	-3	-60.00%
ROBBERY	2	2	0	0.00%
SEXUAL OFFENCES	19	12	7	58.33%
THEFT OFFENCES	80	63	17	26.98%
VIOLENCE AGAINST THE PERSON	54	47	7	14.89%

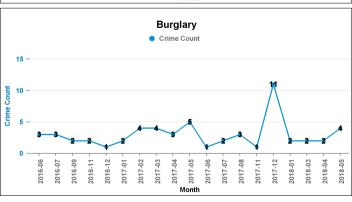
Resolved Rate (past
4.76%
100.00%
25.00%
50.00%
50.00%
15.79%
16.67%

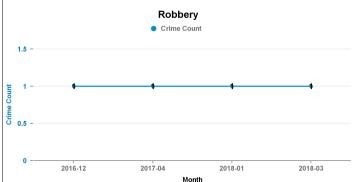




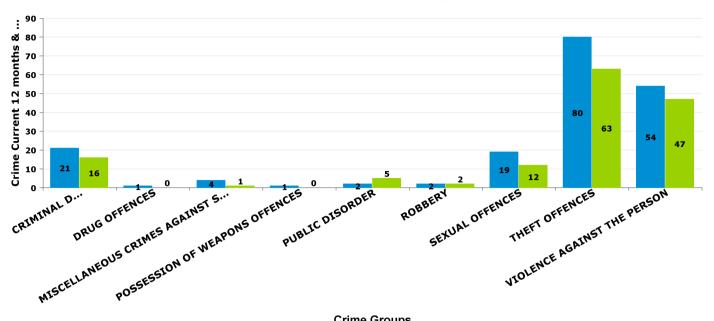








■ Crime Current 12 months Crime Previous 12 months

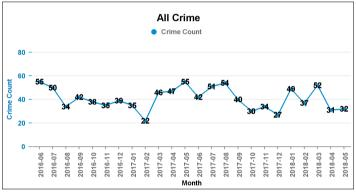


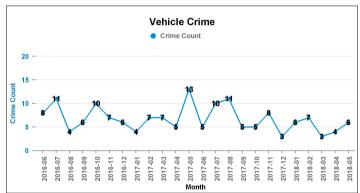
Crime Groups

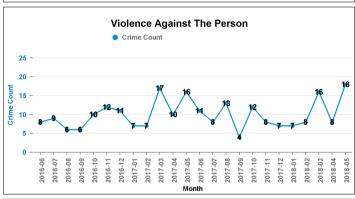
ROTHWELL

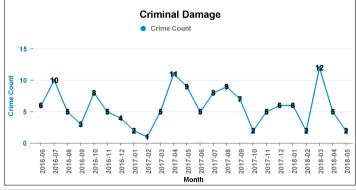
Crime Group	Current 12 mths	Previous12 mths	+/- Crime	% Change
CRIMINAL DAMAGE & ARSON	71	70	1	1.43%
DRUG OFFENCES	8	14	-6	-42.86%
MISCELLANEOUS CRIMES AGAINST SOCIETY	6	8	-2	-25.00%
POSSESSION OF WEAPONS OFFENCES	3	4	-1	-25.00%
PUBLIC DISORDER	16	6	10	166.67%
ROBBERY	3	4	-1	-25.00%
SEXUAL OFFENCES	18	12	6	50.00%
THEFT OFFENCES	234	261	-27	-10.34%
VIOLENCE AGAINST THE PERSON	140	130	10	7.69%

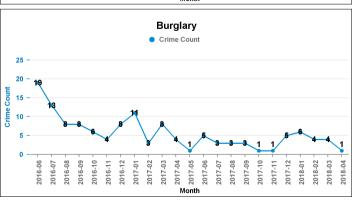
Number of resolved Crimes	Resolved Rate (past 12mths)
9	12.68%
5	62.50%
2	33.33%
1	33.33%
2	12.50%
1	5.56%
8	3.42%
23	16.43%
-	

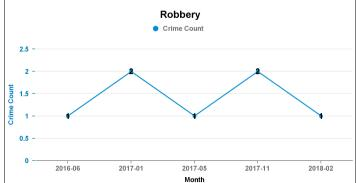




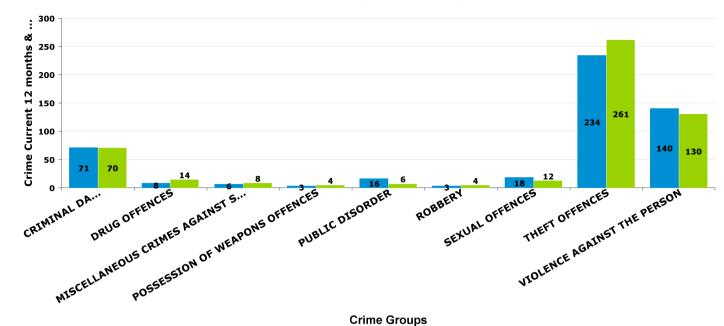








■ Crime Current 12 months Crime Previous 12 months



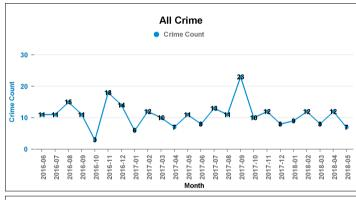
Kettering Rural

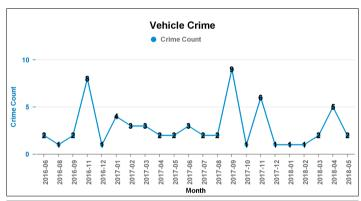
KETTERING

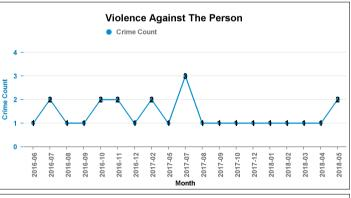
QUEEN ELEANOR AND BUCCLEUCH

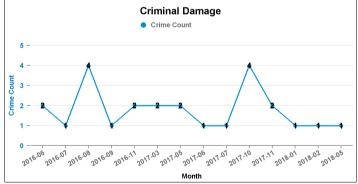
Crime Group	Current 12 mths	Previous 12 mths	+/- Crime	% Change
CRIMINAL DAMAGE & ARSON	14	14	0	0.00%
DRUG OFFENCES	2	2	0	0.00%
MISCELLANEOUS CRIMES AGAINST SOCIETY	1	1	0	0.00%
POSSESSION OF WEAPONS OFFENCES	1	1	0	0.00%
PUBLIC DISORDER	3	0	3	-100.00%
ROBBERY	0	0	0	-100.00%
SEXUAL OFFENCES	1	1	0	0.00%
THEFT OFFENCES	98	97	1	1.03%
VIOLENCE AGAINST THE PERSON	18	17	1	5.88%

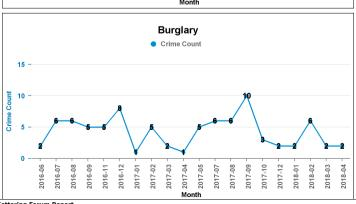
Number of resolved Crimes	Resolved Rate (past 12mths)
1	7.14%
1	
1	100.00%
1	1.02%
6	33.33%

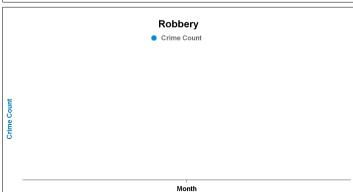


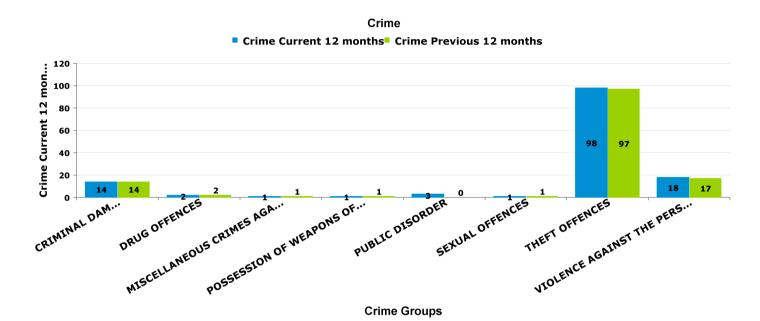










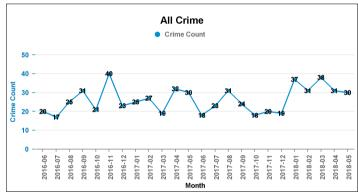


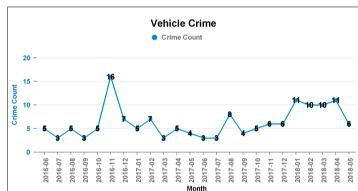
Kettering Forum Report Supplied by Corporate Performance Team ext 343693 or corporateperformance2@northants.pnn.police.uk

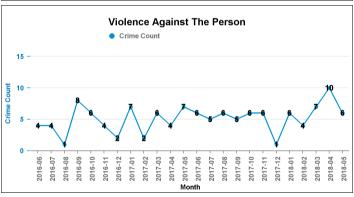
SLADE

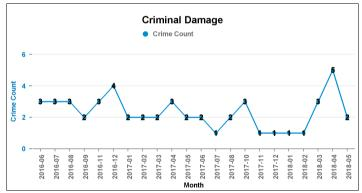
Crime Group	Current 12 mths	Previous 12 mths	+/- Crime	% Change
CRIMINAL DAMAGE & ARSON	24	32	-8	-25.00%
DRUG OFFENCES	2	3	-1	-33.33%
MISCELLANEOUS CRIMES AGAINST SOCIETY	4	5	-1	-20.00%
POSSESSION OF WEAPONS OFFENCES	1	3	-2	-66.67%
PUBLIC DISORDER	10	2	8	400.00%
ROBBERY	3	2	1	50.00%
SEXUAL OFFENCES	7	3	4	133.33%
THEFT OFFENCES	201	205	-4	-1.95%
VIOLENCE AGAINST THE PERSON	74	60	14	23.33%

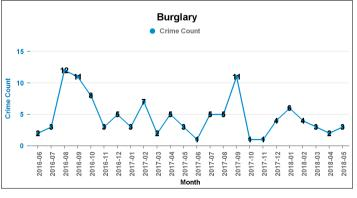
Resolved Rate (past 12mths)
16.67%
50.00%
100.00%
70.00%
33.33%
4.48%
12.16%

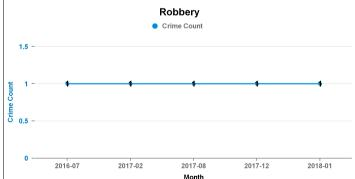




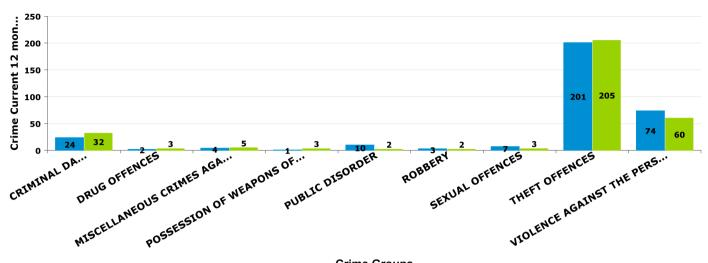








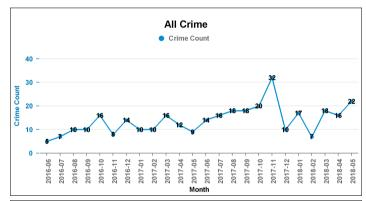


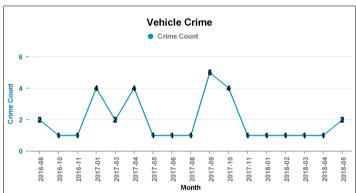


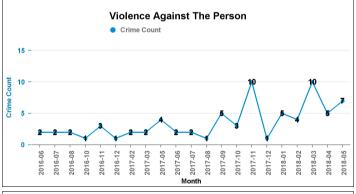
WELLAND

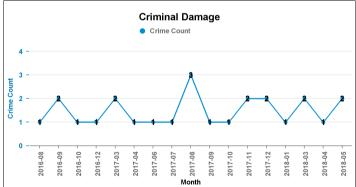
Crime Group	Current 12 mths	Previous 12 mths	+/- Crime	% Change
CRIMINAL DAMAGE & ARSON	19	11	8	72.73%
DRUG OFFENCES	7	4	3	75.00%
MISCELLANEOUS CRIMES AGAINST SOCIETY	3	0	3	-100.00%
POSSESSION OF WEAPONS OFFENCES	0	0	0	-100.00%
PUBLIC DISORDER	3	2	1	50.00%
ROBBERY	1	1	0	0.00%
SEXUAL OFFENCES	1	3	-2	-66.67%
THEFT OFFENCES	119	87	32	36.78%
VIOLENCE AGAINST THE PERSON	57	22	35	159.09%

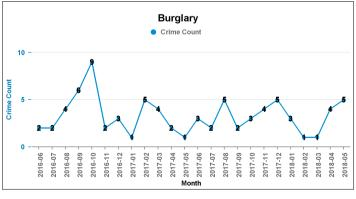
Resolved Rate (past 12mths)
36.84%
200.00%
66.67%
166.67%
200.00%
7.56%
68.42%

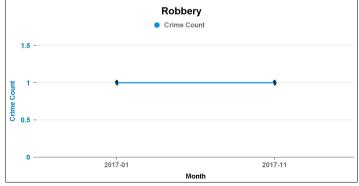




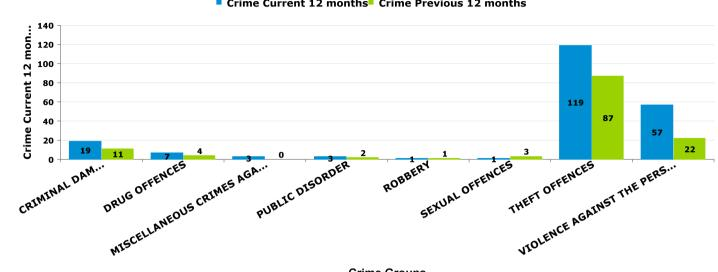












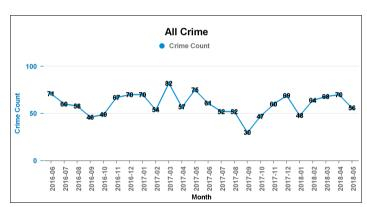
Crime Groups

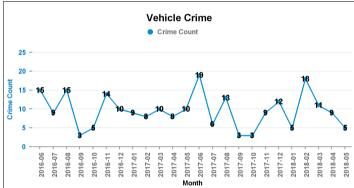
Kettering Town

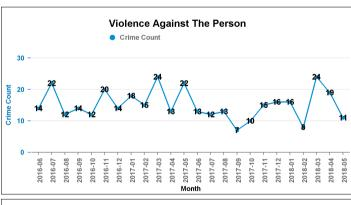
KETTERING

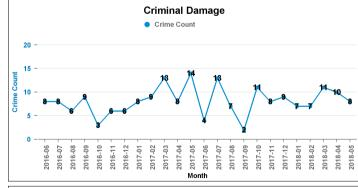
ALL SAINTS

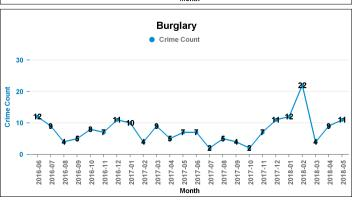
Crime Group	Current 12 mths	Previous 12 mths	+/- Crime	% Change	Number of resolved Crimes	Resolved Rate (past 12mths)
CRIMINAL DAMAGE & ARSON	103	102	1	0.98%	23	22.33%
DRUG OFFENCES	37	30	7	23.33%	32	86.49%
MISCELLANEOUS CRIMES AGAINST SOCIETY	9	8	1	12.50%	2	22.22%
POSSESSION OF WEAPONS OFFENCES	11	11	0	0.00%	5	45.45%
PUBLIC DISORDER	14	13	1	7.69%	4	28.57%
ROBBERY	18	26	-8	-30.77%	5	27.78%
SEXUAL OFFENCES	19	34	-15	-44.12%	5	26.32%
THEFT OFFENCES	302	335	-33	-9.85%	41	13.58%
VIOLENCE AGAINST THE PERSON	198	217	-19	-8.76%	36	18.18%

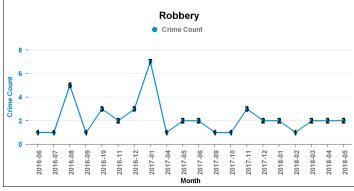


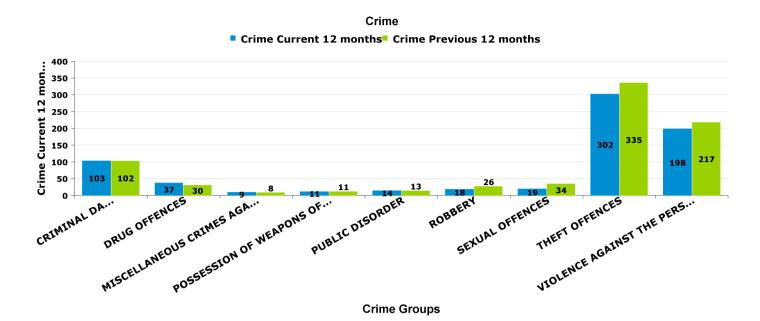






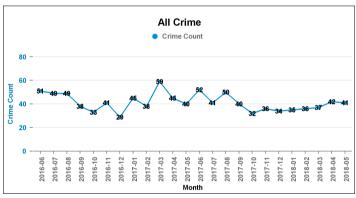


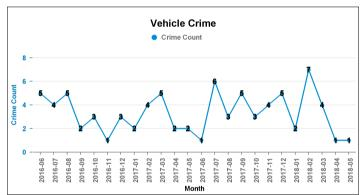


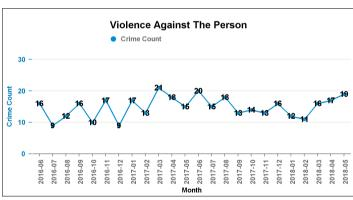


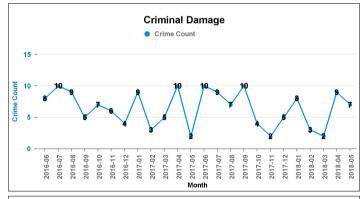
AVONDALE GRANGE

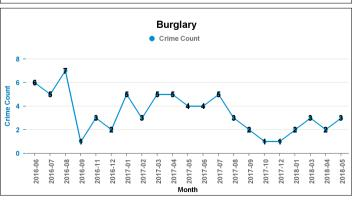
Crime Group	Current 12 mths	Previous 12 mths	+/- Crime	% Change	Number of resolved Crimes	Resolved Rate (past 12mths)
CRIMINAL DAMAGE & ARSON	78	83	-5	-6.02%	6	7.69%
DRUG OFFENCES	25	13	12	92.31%	14	56.00%
MISCELLANEOUS CRIMES AGAINST SOCIETY	7	13	-6	-46.15%	1	14.29%
POSSESSION OF WEAPONS OFFENCES	7	7	0	0.00%	2	28.57%
PUBLIC DISORDER	18	11	7	63.64%	4	22.22%
ROBBERY	6	6	0	0.00%	4	66.67%
SEXUAL OFFENCES	35	31	4	12.90%	3	8.57%
THEFT OFFENCES	116	180	-64	-35.56%	16	13.79%
VIOLENCE AGAINST THE PERSON	215	196	19	9.69%	28	13.02%

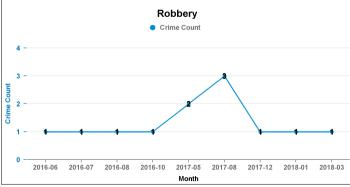




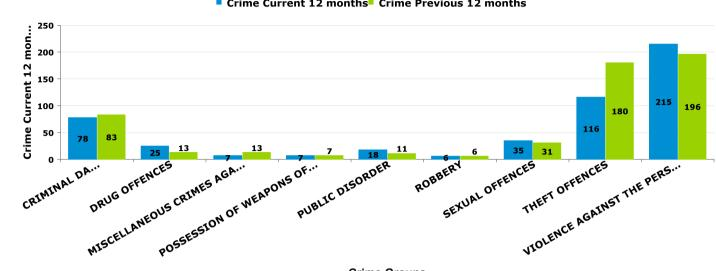






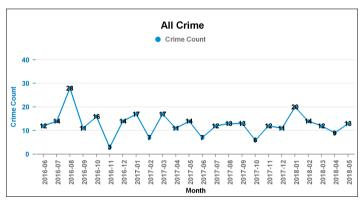


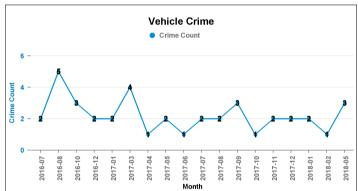
Crime Crime Current 12 months Crime Previous 12 months

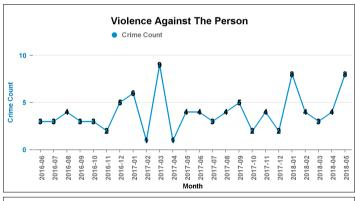


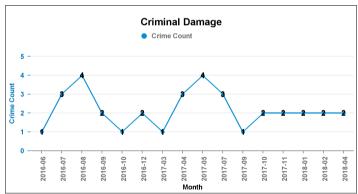
BRAMBLESIDE

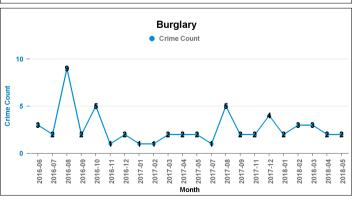
Crime Group	Current 12 mths	Previous 12 mths	+/- Crime	% Change	Number of resolved Crimes	Resolved Rate (past 12mths)
CRIMINAL DAMAGE & ARSON	14	23	-9	-39.13%	1	7.14%
DRUG OFFENCES	4	4	0	0.00%	4	100.00%
MISCELLANEOUS CRIMES AGAINST SOCIETY	1	4	-3	-75.00%	1	100.00%
POSSESSION OF WEAPONS OFFENCES	1	1	0	0.00%	1	100.00%
PUBLIC DISORDER	2	4	-2	-50.00%		
ROBBERY	3	2	1	50.00%	1	33.33%
SEXUAL OFFENCES	4	9	-5	-55.56%	1	25.00%
THEFT OFFENCES	62	73	-11	-15.07%	1	1.61%
VIOLENCE AGAINST THE PERSON	61	51	10	19.61%	16	26.23%

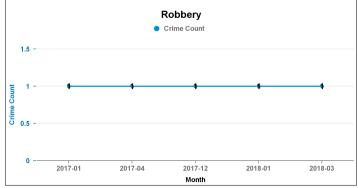




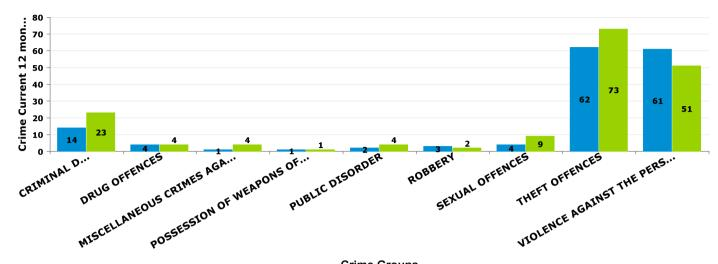








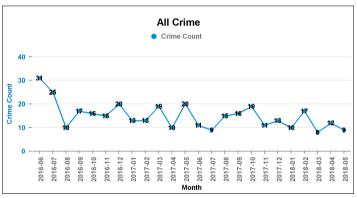
Crime Crime Current 12 months Crime Previous 12 months

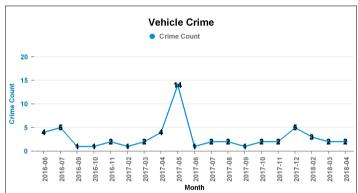


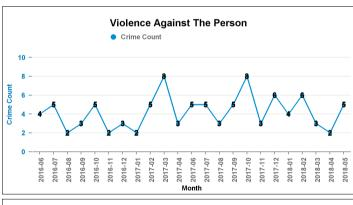
Crime Groups

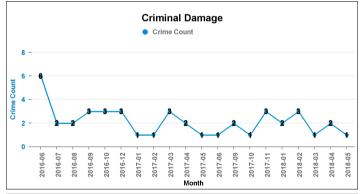
ISE LODGE

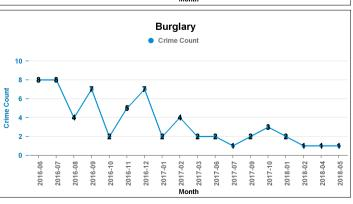
Crime Group	Current 12 mths	Previous 12 mths	+/- Crime	% Change	Number of resolved Crimes	Resolved Rate (past 12mths)
CRIMINAL DAMAGE & ARSON	16	28	-12	-42.86%	3	18.75%
DRUG OFFENCES	2	3	-1	-33.33%	1	50.00%
MISCELLANEOUS CRIMES AGAINST SOCIETY	4	5	-1	-20.00%	2	50.00%
POSSESSION OF WEAPONS OFFENCES	2	0	2	-100.00%	1	50.00%
PUBLIC DISORDER	8	7	1	14.29%	5	62.50%
ROBBERY	2	2	0	0.00%		
SEXUAL OFFENCES	6	11	-5	-45.45%		
THEFT OFFENCES	55	111	-56	-50.45%	13	23.64%
VIOLENCE AGAINST THE PERSON	66	47	19	40.43%	21	31.82%

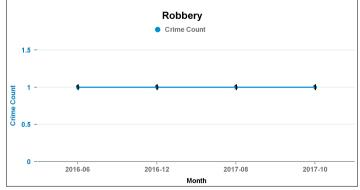




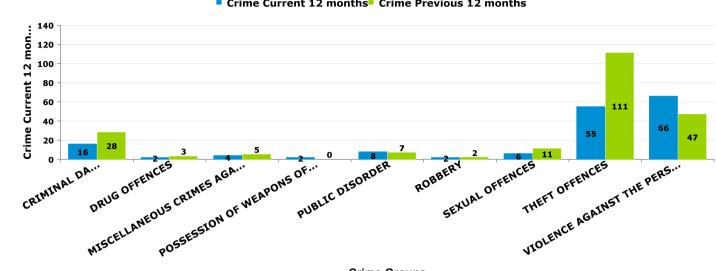






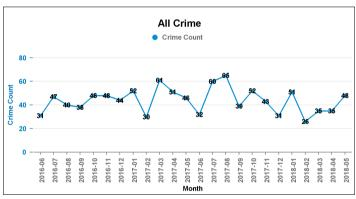


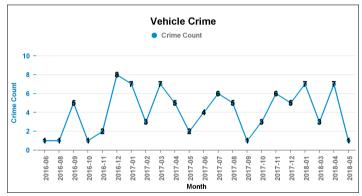
Crime Crime Current 12 months Crime Previous 12 months

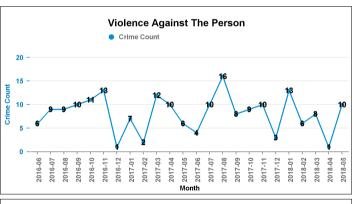


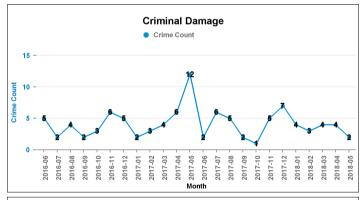
NORTHFIELD

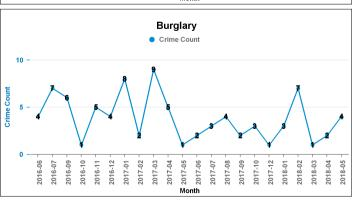
Crime Group	Current 12 mths	Previous 12 mths	+/- Crime	% Change	Number of resolved Crimes	Resolved Rate (past 12mths)
CRIMINAL DAMAGE & ARSON	47	57	-10	-17.54%	6	12.77%
DRUG OFFENCES	20	10	10	100.00%	12	60.00%
MISCELLANEOUS CRIMES AGAINST SOCIETY	5	5	0	0.00%	1	20.00%
POSSESSION OF WEAPONS OFFENCES	2	6	-4	-66.67%	2	100.00%
PUBLIC DISORDER	6	6	0	0.00%	1	16.67%
ROBBERY	11	7	4	57.14%	5	45.45%
SEXUAL OFFENCES	9	5	4	80.00%		
THEFT OFFENCES	319	344	-25	-7.27%	52	16.30%
VIOLENCE AGAINST THE PERSON	114	99	15	15.15%	28	24.56%

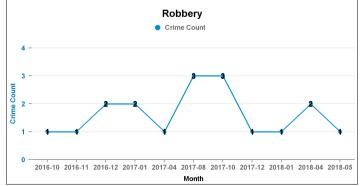




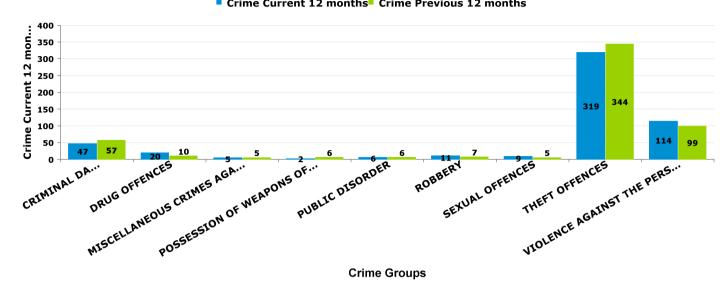






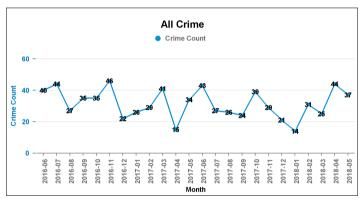


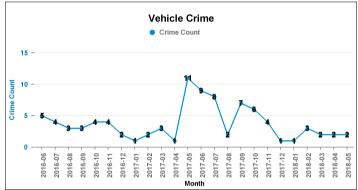
Crime ■ Crime Current 12 months Crime Previous 12 months

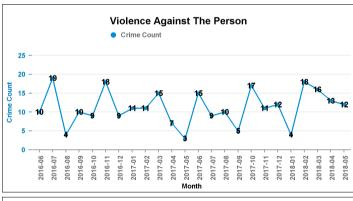


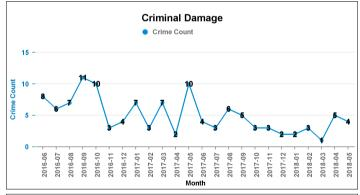
PIPERS HILL

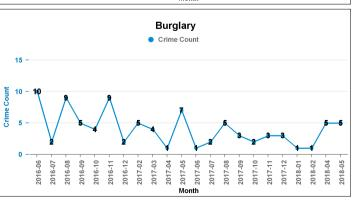
Crime Group	Current 12 mths	Previous 12 mths	+/- Crime	% Change	Number of resolved Crimes	Resolved Rate (past 12mths)
CRIMINAL DAMAGE & ARSON	41	78	-37	-47.44%	7	17.07%
DRUG OFFENCES	12	13	-1	-7.69%	5	41.67%
MISCELLANEOUS CRIMES AGAINST SOCIETY	6	9	-3	-33.33%	2	33.33%
POSSESSION OF WEAPONS OFFENCES	3	2	1	50.00%		
PUBLIC DISORDER	7	5	2	40.00%	3	42.86%
ROBBERY	7	7	0	0.00%	4	57.14%
SEXUAL OFFENCES	17	23	-6	-26.09%		
THEFT OFFENCES	125	131	-6	-4.58%	12	9.60%
VIOLENCE AGAINST THE PERSON	153	134	19	14.18%	19	12.42%

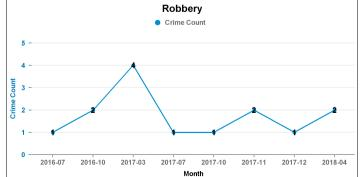




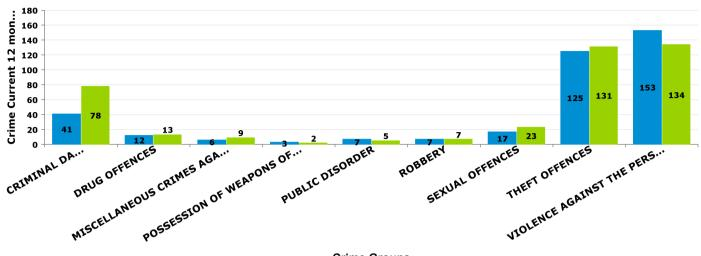






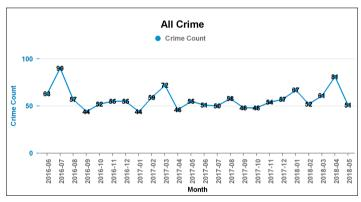


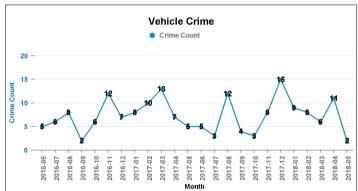
Crime ■ Crime Current 12 months Crime Previous 12 months

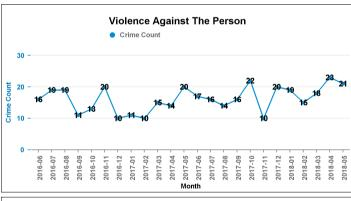


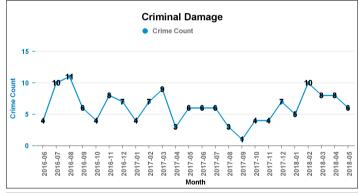
ST MICHAELS AND WICKSTEED

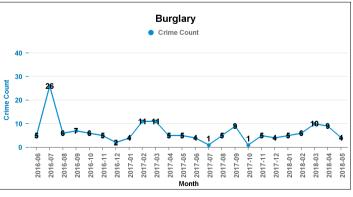
Crime Group	Current 12 mths	Previous 12 mths	+/- Crime	% Change	Number of resolved Crimes	Resolved Rate (past 12mths)
CRIMINAL DAMAGE & ARSON	72	83	-11	-13.25%	5	6.94%
DRUG OFFENCES	16	12	4	33.33%	8	50.00%
MISCELLANEOUS CRIMES AGAINST SOCIETY	15	16	-1	-6.25%	5	33.33%
POSSESSION OF WEAPONS OFFENCES	5	8	-3	-37.50%	1	20.00%
PUBLIC DISORDER	26	21	5	23.81%	7	26.92%
ROBBERY	3	7	-4	-57.14%		
SEXUAL OFFENCES	28	20	8	40.00%	4	14.29%
THEFT OFFENCES	302	347	-45	-12.97%	22	7.28%
VIOLENCE AGAINST THE PERSON	226	190	36	18.95%	44	19.47%

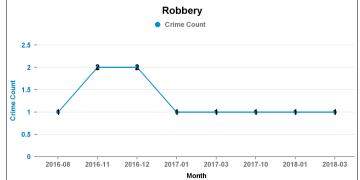




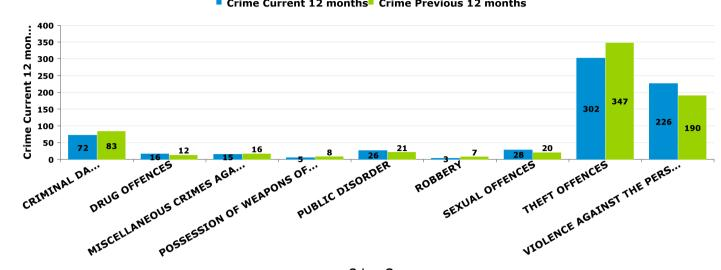








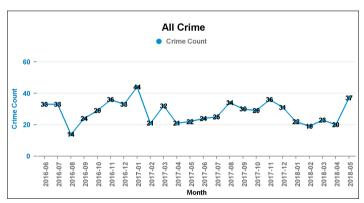
Crime ■ Crime Current 12 months Crime Previous 12 months

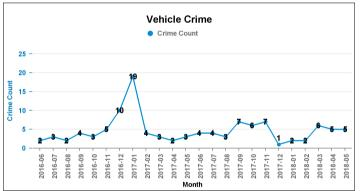


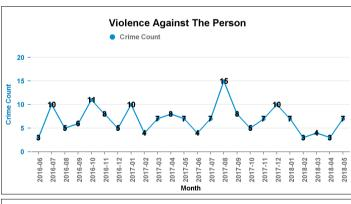
Crime Groups

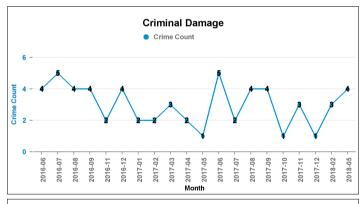
ST PETERS

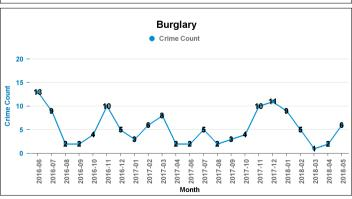
Crime Group	Current 12 mths	Previous 12 mths	+/- Crime	% Change	Number of resolved Crimes	Resolved Rate (past 12mths)
CRIMINAL DAMAGE & ARSON	27	33	-6	-18.18%	7	25.93%
DRUG OFFENCES	9	4	5	125.00%	2	22.22%
MISCELLANEOUS CRIMES AGAINST SOCIETY	7	3	4	133.33%	1	14.29%
POSSESSION OF WEAPONS OFFENCES	2	0	2	-100.00%		
PUBLIC DISORDER	12	11	1	9.09%	4	33.33%
ROBBERY	0	2	-2	-100.00%	2	
SEXUAL OFFENCES	9	8	1	12.50%	4	44.44%
THEFT OFFENCES	184	197	-13	-6.60%	14	7.61%
VIOLENCE AGAINST THE PERSON	84	91	-7	-7.69%	32	38.10%

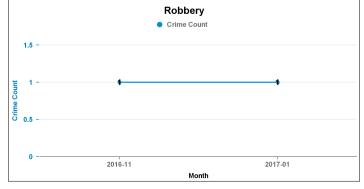




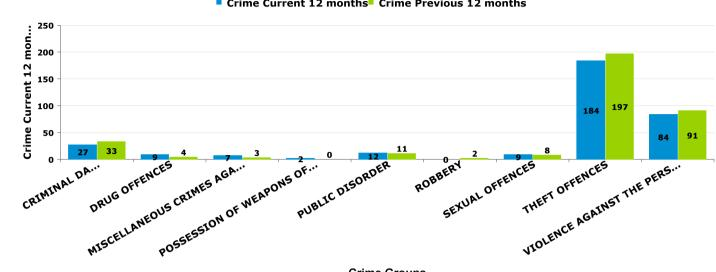








Crime Crime Current 12 months Crime Previous 12 months

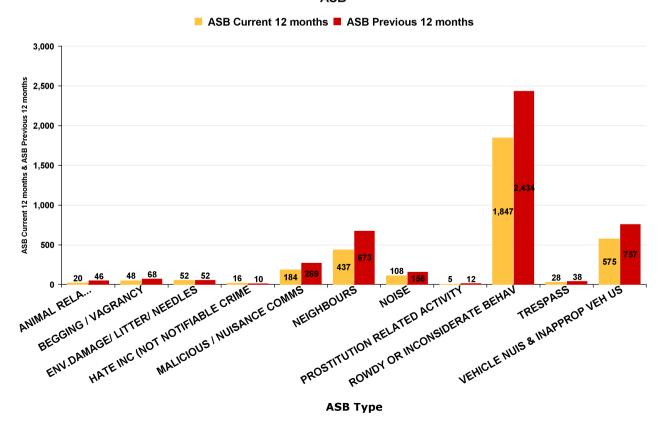


ASB Reports by CSP Sector and Ward

KETTERING

ASB Type	Current 12 mths	Previous 12 mths	+/- Crime	% Change
ANIMAL RELATED INC ANTI-SOCIAL	20	46	-26	-56.52%
BEGGING / VAGRANCY	48	68	-20	-29.41%
ENV.DAMAGE/ LITTER/ NEEDLES	52	52	0	0.00%
HATE INC (NOT NOTIFIABLE CRIME	16	10	6	60.00%
MALICIOUS / NUISANCE COMMS	184	269	-85	-31.60%
NEIGHBOURS	437	673	-236	-35.07%
NOISE	108	156	-48	-30.77%
PROSTITUTION RELATED ACTIVITY	5	12	-7	-58.33%
ROWDY OR INCONSIDERATE BEHAV	1,847	2,434	-587	-24.12%
TRESPASS	28	38	-10	-26.32%
VEHICLE NUIS & INAPPROP VEH US	575	757	-182	-24.04%
Sum:	3,320	4,515	-1,195	-26.47%





ASB Reports by CSP Sector and Ward

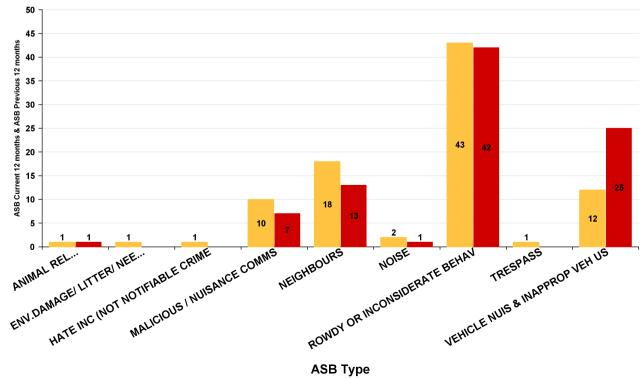
Kettering A6 Towns ASB

KETTERING

Barton

ASB Type	Current 12 mths	Previous 12 mths	+/- Crime	% Change
ANIMAL RELATED INC ANTI-SOCIAL	1	1	0	0.00%
ENV.DAMAGE/ LITTER/ NEEDLES	1		1	-100.00%
HATE INC (NOT NOTIFIABLE CRIME	1		1	-100.00%
MALICIOUS / NUISANCE COMMS	10	7	3	42.86%
NEIGHBOURS	18	13	5	38.46%
NOISE	2	1	1	100.00%
ROWDY OR INCONSIDERATE BEHAV	43	42	1	2.38%
TRESPASS	1		1	-100.00%
VEHICLE NUIS & INAPPROP VEH US	12	25	-13	-52.00%
Sum:	89	89	0	0.00%

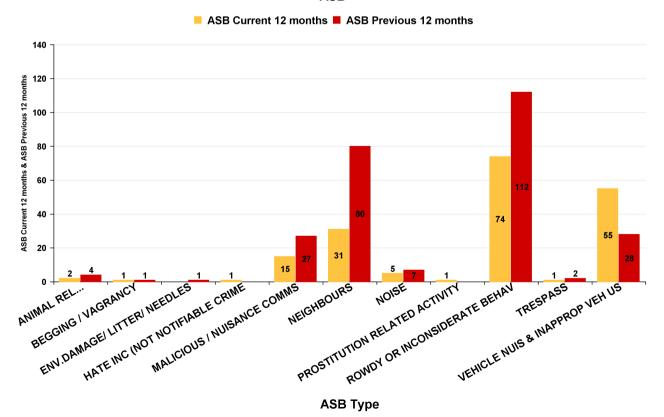




Burton Latimer

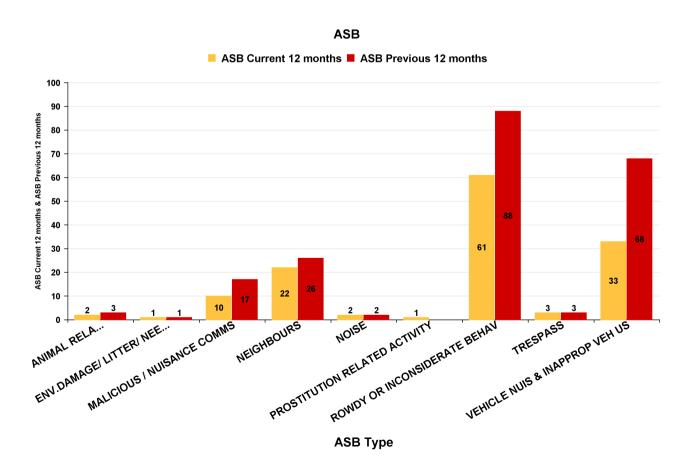
ASB Type	Current 12 mths	Previous 12 mths	+/- Crime	% Change
ANIMAL RELATED INC ANTI-SOCIAL	2	4	-2	-50.00%
BEGGING / VAGRANCY	1	1	0	0.00%
ENV.DAMAGE/ LITTER/ NEEDLES		1	-1	-100.00%
HATE INC (NOT NOTIFIABLE CRIME	1		1	-100.00%
MALICIOUS / NUISANCE COMMS	15	27	-12	-44.44%
NEIGHBOURS	31	80	-49	-61.25%
NOISE	5	7	-2	-28.57%
PROSTITUTION RELATED ACTIVITY	1		1	-100.00%
ROWDY OR INCONSIDERATE BEHAV	74	112	-38	-33.93%
TRESPASS	1	2	-1	-50.00%
VEHICLE NUIS & INAPPROP VEH US	55	28	27	96.43%
Sum:	186	262	-76	-29.01%





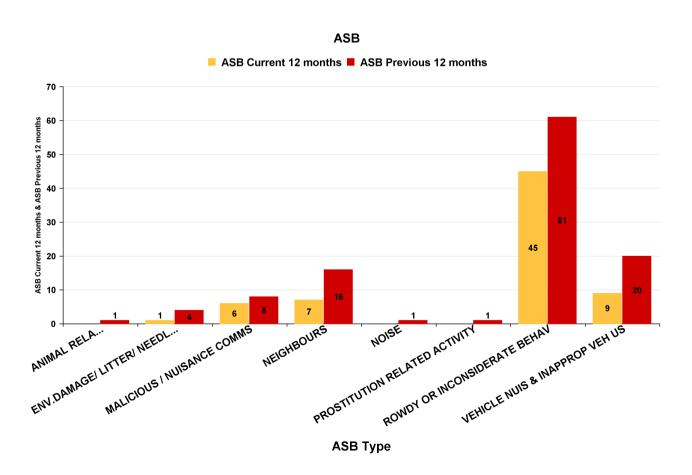
Desborough Loatland

ASB Type	Current 12 mths	Previous 12 mths	+/- Crime	% Change
ANIMAL RELATED INC ANTI-SOCIAL	2	3	-1	-33.33%
ENV.DAMAGE/ LITTER/ NEEDLES	1	1	0	0.00%
MALICIOUS / NUISANCE COMMS	10	17	-7	-41.18%
NEIGHBOURS	22	26	-4	-15.38%
NOISE	2	2	0	0.00%
PROSTITUTION RELATED ACTIVITY	1		1	-100.00%
ROWDY OR INCONSIDERATE BEHAV	61	88	-27	-30.68%
TRESPASS	3	3	0	0.00%
VEHICLE NUIS & INAPPROP VEH US	33	68	-35	-51.47%
Sum:	135	208	-73	-35.10%



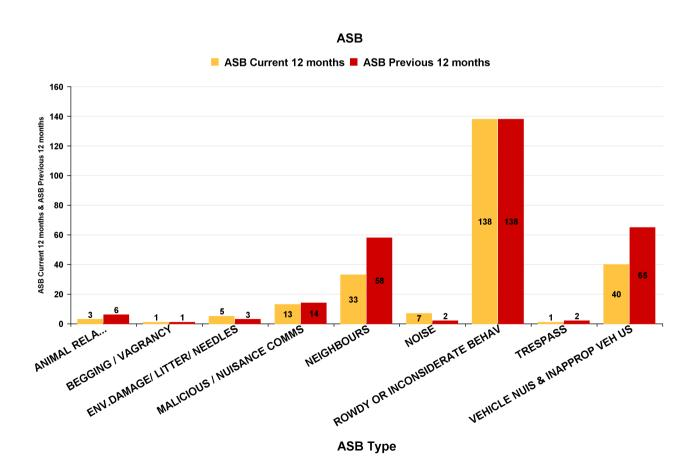
Desborough St Giles

ASB Type	Current 12 mths	Previous 12 mths	+/- Crime	% Change
ANIMAL RELATED INC ANTI-SOCIAL		1	-1	-100.00%
ENV.DAMAGE/ LITTER/ NEEDLES	1	4	-3	-75.00%
MALICIOUS / NUISANCE COMMS	6	8	-2	-25.00%
NEIGHBOURS	7	16	-9	-56.25%
NOISE		1	-1	-100.00%
PROSTITUTION RELATED ACTIVITY		1	-1	-100.00%
ROWDY OR INCONSIDERATE BEHAV	45	61	-16	-26.23%
VEHICLE NUIS & INAPPROP VEH US	9	20	-11	-55.00%
Sum:	68	112	-44	-39.29%



Rothwell

ASB Type	Current 12 mths	Previous 12 mths	+/- Crime	% Change
ANIMAL RELATED INC ANTI-SOCIAL	3	6	-3	-50.00%
BEGGING / VAGRANCY	1	1	0	0.00%
ENV.DAMAGE/ LITTER/ NEEDLES	5	3	2	66.67%
MALICIOUS / NUISANCE COMMS	13	14	-1	-7.14%
NEIGHBOURS	33	58	-25	-43.10%
NOISE	7	2	5	250.00%
ROWDY OR INCONSIDERATE BEHAV	138	138	0	0.00%
TRESPASS	1	2	-1	-50.00%
VEHICLE NUIS & INAPPROP VEH US	40	65	-25	-38.46%
Sum:	241	289	-48	-16.61%



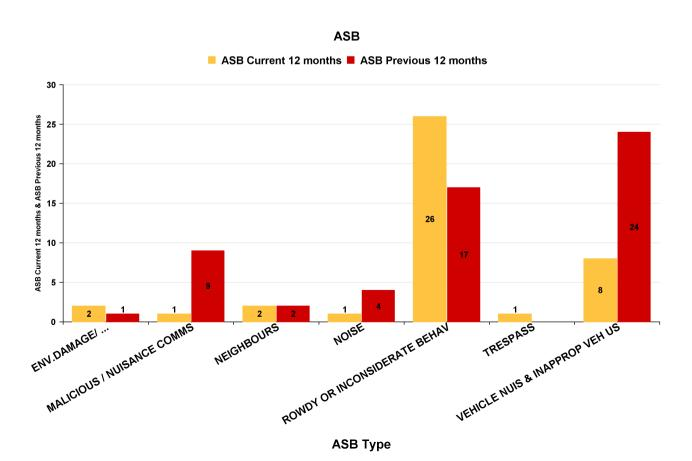
Page 5 of 5 Reference Number: 0000

Kettering Rural

KETTERING

Queen Eleanor and Buccleuch

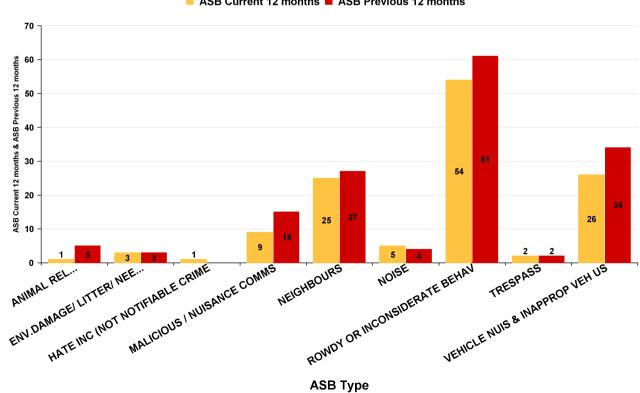
ASB Type	Current 12 Months 2017-06 2018-05	Previous 12 Months 2016-06 2017-05	+/- Crime	% Change
ENV.DAMAGE/ LITTER/ NEEDLES	2	1	1	100.00%
MALICIOUS / NUISANCE COMMS	1	9	-8	-88.89%
NEIGHBOURS	2	2	0	0.00%
NOISE	1	4	-3	-75.00%
ROWDY OR INCONSIDERATE BEHAV	26	17	9	52.94%
TRESPASS	1		1	-100.00%
VEHICLE NUIS & INAPPROP VEH US	8	24	-16	-66.67%
Sum:	41	57	-16	-28.07%



Slade

ASB Type	Current 12 Months 2017-06 2018-05	Previous 12 Months 2016-06 2017-05	+/- Crime	% Change
ANIMAL RELATED INC ANTI-SOCIAL	1	5	-4	-80.00%
ENV.DAMAGE/ LITTER/ NEEDLES	3	3	0	0.00%
HATE INC (NOT NOTIFIABLE CRIME	1		1	-100.00%
MALICIOUS / NUISANCE COMMS	9	15	-6	-40.00%
NEIGHBOURS	25	27	-2	-7.41%
NOISE	5	4	1	25.00%
ROWDY OR INCONSIDERATE BEHAV	54	61	-7	-11.48%
TRESPASS	2	2	0	0.00%
VEHICLE NUIS & INAPPROP VEH US	26	34	-8	-23.53%
Sum:	126	151	-25	-16.56%

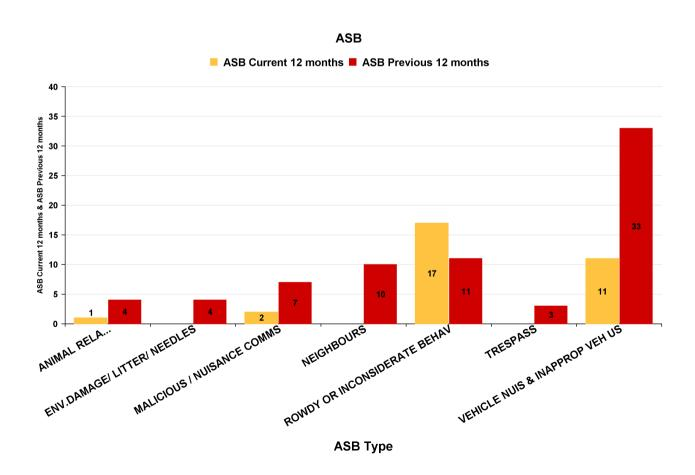




Northamptonshire Police
Webi 4.1 Report

Welland

ASB Type	Current 12 Months 2017-06 2018-05	Previous 12 Months 2016-06 2017-05	+/- Crime	% Change
ANIMAL RELATED INC ANTI-SOCIAL	1	4	-3	-75.00%
ENV.DAMAGE/ LITTER/ NEEDLES		4	-4	-100.00%
MALICIOUS / NUISANCE COMMS	2	7	-5	-71.43%
NEIGHBOURS		10	-10	-100.00%
ROWDY OR INCONSIDERATE BEHAV	17	11	6	54.55%
TRESPASS		3	-3	-100.00%
VEHICLE NUIS & INAPPROP VEH US	11	33	-22	-66.67%
Sum:	31	72	-41	-56.94%



ASB Reports by CSP Sector and Ward

KETTERING

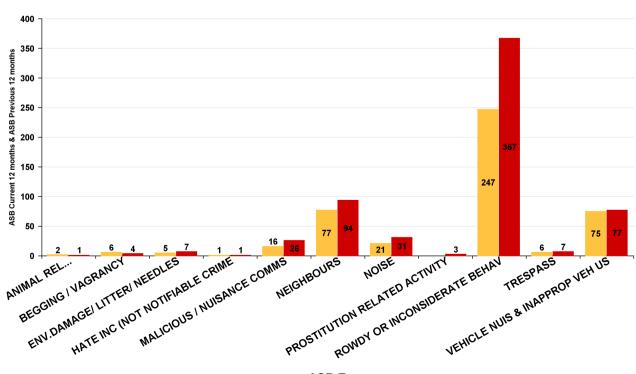
Kettering Town ASB

All Saints

ASB Type	Current 12 Months 2017-06 2018-05	Previous 12 Months 2016-06 2017-05	+/- Crime	% Change
ANIMAL RELATED INC ANTI-SOCIAL	2	1	1	100.00%
BEGGING / VAGRANCY	6	4	2	50.00%
ENV.DAMAGE/ LITTER/ NEEDLES	5	7	-2	-28.57%
HATE INC (NOT NOTIFIABLE CRIME	1	1	0	0.00%
MALICIOUS / NUISANCE COMMS	16	26	-10	-38.46%
NEIGHBOURS	77	94	-17	-18.09%
NOISE	21	31	-10	-32.26%
PROSTITUTION RELATED ACTIVITY		3	-3	-100.00%
ROWDY OR INCONSIDERATE BEHAV	247	367	-120	-32.70%
TRESPASS	6	7	-1	-14.29%
VEHICLE NUIS & INAPPROP VEH US	75	77	-2	-2.60%
Sum:	456	618	-162	-26.21%

ASB



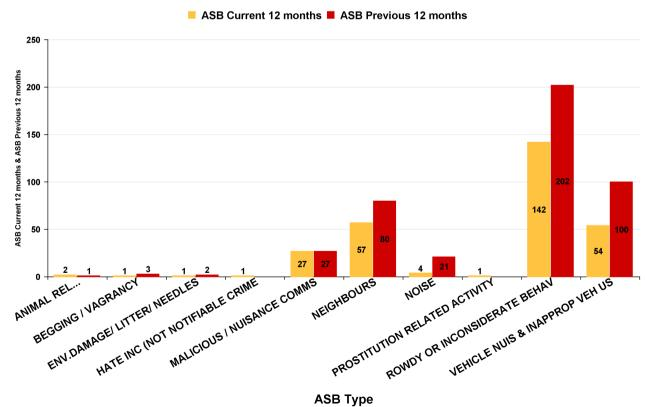


ASB Reports by CSP Sector and Ward

Avondale Grange

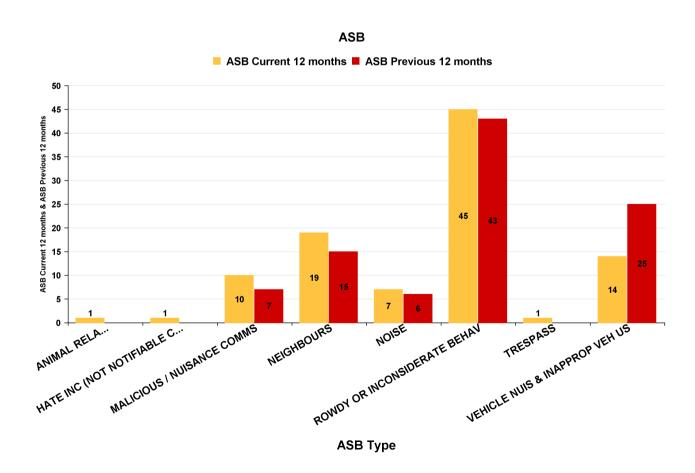
ASB Type	Current 12 Months 2017-06 2018-05	Previous 12 Months 2016-06 2017-05	+/- Crime	% Change
ANIMAL RELATED INC ANTI-SOCIAL	2	1	1	100.00%
BEGGING / VAGRANCY	1	3	-2	-66.67%
ENV.DAMAGE/ LITTER/ NEEDLES	1	2	-1	-50.00%
HATE INC (NOT NOTIFIABLE CRIME	1		1	-100.00%
MALICIOUS / NUISANCE COMMS	27	27	0	0.00%
NEIGHBOURS	57	80	-23	-28.75%
NOISE	4	21	-17	-80.95%
PROSTITUTION RELATED ACTIVITY	1		1	-100.00%
ROWDY OR INCONSIDERATE BEHAV	142	202	-60	-29.70%
VEHICLE NUIS & INAPPROP VEH US	54	100	-46	-46.00%
Sum:	290	436	-146	-33.49%





Brambleside

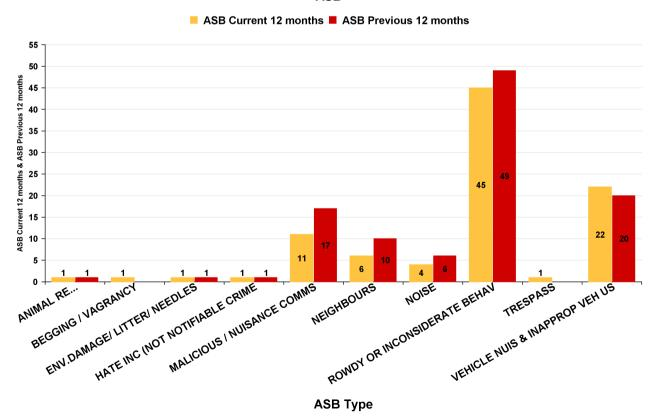
ASB Type	Current 12 Months 2017-06 2018-05	Previous 12 Months 2016-06 2017-05	+/- Crime	% Change
ANIMAL RELATED INC ANTI-SOCIAL	1		1	-100.00%
HATE INC (NOT NOTIFIABLE CRIME	1		1	-100.00%
MALICIOUS / NUISANCE COMMS	10	7	3	42.86%
NEIGHBOURS	19	15	4	26.67%
NOISE	7	6	1	16.67%
ROWDY OR INCONSIDERATE BEHAV	45	43	2	4.65%
TRESPASS	1		1	-100.00%
VEHICLE NUIS & INAPPROP VEH US	14	25	-11	-44.00%
Sum:	98	96	2	2.08%



Ise Lodge

ASB Type	Current 12 Months 2017-06 2018-05	Previous 12 Months 2016-06 2017-05	+/- Crime	% Change
ANIMAL RELATED INC ANTI-SOCIAL	1	1	0	0.00%
BEGGING / VAGRANCY	1		1	-100.00%
ENV.DAMAGE/ LITTER/ NEEDLES	1	1	0	0.00%
HATE INC (NOT NOTIFIABLE CRIME	1	1	0	0.00%
MALICIOUS / NUISANCE COMMS	11	17	-6	-35.29%
NEIGHBOURS	6	10	-4	-40.00%
NOISE	4	6	-2	-33.33%
ROWDY OR INCONSIDERATE BEHAV	45	49	-4	-8.16%
TRESPASS	1		1	-100.00%
VEHICLE NUIS & INAPPROP VEH US	22	20	2	10.00%
Sum:	93	105	-12	-11.43%





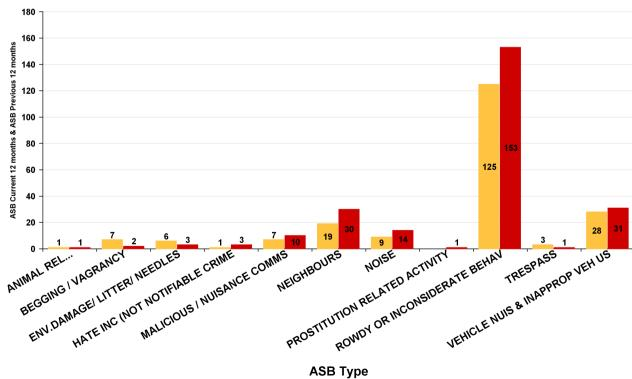
ASB Reports by CSP Sector and Ward

Northfield

ASB Type	Current 12 Months 2017-06 2018-05	Previous 12 Months 2016-06 2017-05	+/- Crime	% Change
ANIMAL RELATED INC ANTI-SOCIAL	1	1	0	0.00%
BEGGING / VAGRANCY	7	2	5	250.00%
ENV.DAMAGE/ LITTER/ NEEDLES	6	3	3	100.00%
HATE INC (NOT NOTIFIABLE CRIME	1	3	-2	-66.67%
MALICIOUS / NUISANCE COMMS	7	10	-3	-30.00%
NEIGHBOURS	19	30	-11	-36.67%
NOISE	9	14	-5	-35.71%
PROSTITUTION RELATED ACTIVITY		1	-1	-100.00%
ROWDY OR INCONSIDERATE BEHAV	125	153	-28	-18.30%
TRESPASS	3	1	2	200.00%
VEHICLE NUIS & INAPPROP VEH US	28	31	-3	-9.68%
Sum:	206	249	-43	-17.27%







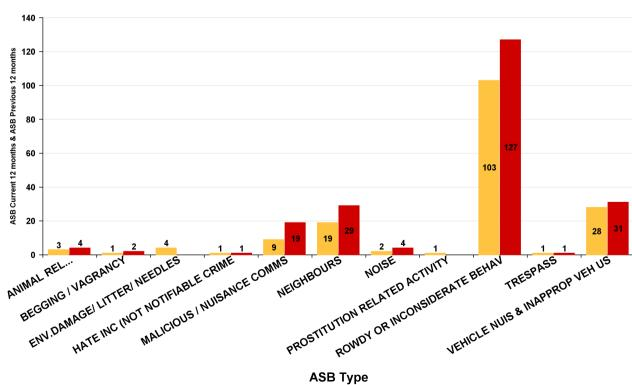
ASB Reports by CSP Sector and Ward

Pipers Hill

ASB Type	Current 12 Months 2017-06 2018-05	Previous 12 Months 2016-06 2017-05	+/- Crime	% Change
ANIMAL RELATED INC ANTI-SOCIAL	3	4	-1	-25.00%
BEGGING / VAGRANCY	1	2	-1	-50.00%
ENV.DAMAGE/ LITTER/ NEEDLES	4		4	-100.00%
HATE INC (NOT NOTIFIABLE CRIME	1	1	0	0.00%
MALICIOUS / NUISANCE COMMS	9	19	-10	-52.63%
NEIGHBOURS	19	29	-10	-34.48%
NOISE	2	4	-2	-50.00%
PROSTITUTION RELATED ACTIVITY	1		1	-100.00%
ROWDY OR INCONSIDERATE BEHAV	103	127	-24	-18.90%
TRESPASS	1	1	0	0.00%
VEHICLE NUIS & INAPPROP VEH US	28	31	-3	-9.68%
Sum:	172	218	-46	-21.10%







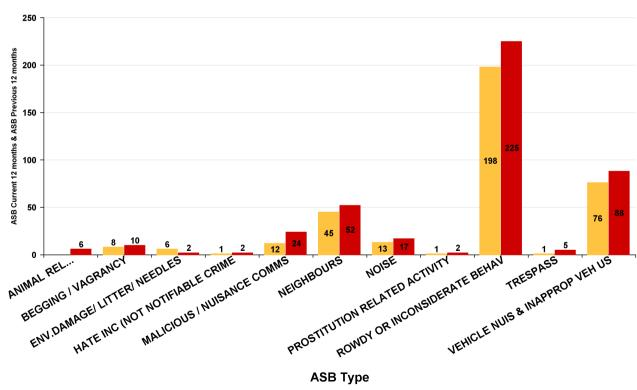
ASB Reports by CSP Sector and Ward

St Michaels and Wicksteed

ASB Type	Current 12 Months 2017-06 2018-05	Previous 12 Months 2016-06 2017-05	+/- Crime	% Change
ANIMAL RELATED INC ANTI-SOCIAL		6	-6	-100.00%
BEGGING / VAGRANCY	8	10	-2	-20.00%
ENV.DAMAGE/ LITTER/ NEEDLES	6	2	4	200.00%
HATE INC (NOT NOTIFIABLE CRIME	1	2	-1	-50.00%
MALICIOUS / NUISANCE COMMS	12	24	-12	-50.00%
NEIGHBOURS	45	52	-7	-13.46%
NOISE	13	17	-4	-23.53%
PROSTITUTION RELATED ACTIVITY	1	2	-1	-50.00%
ROWDY OR INCONSIDERATE BEHAV	198	225	-27	-12.00%
TRESPASS	1	5	-4	-80.00%
VEHICLE NUIS & INAPPROP VEH US	76	88	-12	-13.64%
Sum:	361	433	-72	-16.63%





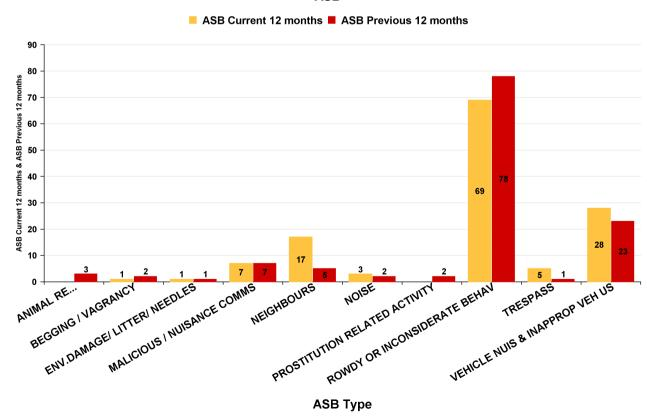


Page 7 of 9 Reference Number: 0000

St Peters

ASB Type	Current 12 Months 2017-06 2018-05	Previous 12 Months 2016-06 2017-05	+/- Crime	% Change
ANIMAL RELATED INC ANTI-SOCIAL		3	-3	-100.00%
BEGGING / VAGRANCY	1	2	-1	-50.00%
ENV.DAMAGE/ LITTER/ NEEDLES	1	1	0	0.00%
MALICIOUS / NUISANCE COMMS	7	7	0	0.00%
NEIGHBOURS	17	5	12	240.00%
NOISE	3	2	1	50.00%
PROSTITUTION RELATED ACTIVITY		2	-2	-100.00%
ROWDY OR INCONSIDERATE BEHAV	69	78	-9	-11.54%
TRESPASS	5	1	4	400.00%
VEHICLE NUIS & INAPPROP VEH US	28	23	5	21.74%
Sum:	131	124	7	5.65%





ASB Reports by CSP Sector and Ward

William Knibb

ASB Type	Current 12 Months 2017-06 2018-05	Previous 12 Months 2016-06 2017-05	+/- Crime	% Change
ANIMAL RELATED INC ANTI-SOCIAL		5	-5	-100.00%
BEGGING / VAGRANCY	21	43	-22	-51.16%
ENV.DAMAGE/ LITTER/ NEEDLES	15	19	-4	-21.05%
HATE INC (NOT NOTIFIABLE CRIME	6	2	4	200.00%
MALICIOUS / NUISANCE COMMS	19	28	-9	-32.14%
NEIGHBOURS	40	126	-86	-68.25%
NOISE	23	34	-11	-32.35%
PROSTITUTION RELATED ACTIVITY		3	-3	-100.00%
ROWDY OR INCONSIDERATE BEHAV	415	660	-245	-37.12%
TRESPASS	1	11	-10	-90.91%
VEHICLE NUIS & INAPPROP VEH US	56	65	-9	-13.85%
Sum:	596	996	-400	-40.16%





