

Site Specific Part 2 Local Plan (SSP2)

Rural Settlement Facilities Background Paper (update)

April 2018

1.0 Background

1.1 The Kettering Borough Rural Master Planning Report (February 2012) presented findings of the Rural Master Planning Project which was prepared in support of an evidence base to inform the emerging Part 2 Local Plan. The project involved a detailed analysis of the rural area in the Borough including all of the villages, which included a facilities assessment for each settlement. This information now requires updating to ensure that it reflects the current position within each of the rural settlements, as it will be an important consideration in determining the sustainability of each settlement alongside the sustainability assessment criteria used to assess potential housing site and employment site allocations through the Part 2 Local Plan.

2.0 Introduction

- 2.1 Facilities available within each settlement were reviewed in May / June 2015 by officers who visited each settlement. To ensure that any further changes leading up until March 2018 have been captured, a further desk top assessment has been undertaken which has involved reviewing the following sources of information:
 - Google maps and Google search
 - Parish Council and Village websites
- 2.2 Facilities recognised as providing a key service to the local community and included within this review are set out below:
 - Churches (including chapels and other buildings of religious use);
 - Community Buildings (i.e. village halls, community centres, buildings which can be rented for community use, etc);
 - Schools (including public children's nurseries, infant, primary and secondary schools);
 - Hotels and Bed and Breakfast (including other uses which provide accommodation;
 - Public Houses (including working men's clubs and other social clubs which offer bar facilities);
 - Retail (includes retail providing day to day retail offer);
 - Hot Food Takeaway;
 - Restaurants and Cafes;
 - Business Units (which offer a service to the local as well as wider community or retail use);
 - Doctors / Health Clinics;
 - Dentists;
 - Opticians;
 - Automatic Teller Machine (ATM) / Daily Banking Facilities.

The review excludes the following:

- Businesses which do not provide a service to the local community;
- Allotments, recreation and play areas
- Part-time / limited services [these are noted instead]
- 2.3 <u>Facilities and Service Mapping</u>
- 2.4 Table 1 (page 4) provides an overview summary of facilities available in each settlement located within the Borough. These are grouped by village category, which are defined accordingly:
- 2.5 **Village Category A** In these locations, there is an emphasis to protect the village's environment and their limited ability to absorb further development. Within these villages development will be on small scale infill sites or sites allocated for rural housing.
- Village Category B These villages are seen as having particularly important Conservation Areas as well as having a particular character and charm, given that these are 'estate villages' associated with the Boughton Estate. It is therefore essential that the character and vitality of these villages is maintained. Therefore in accordance with Policy 11 of the JCS, which allows the designation of sensitive areas where infill development will be resisted or subject to special control, these areas are designated as Category B villages.
- 2.7 Village Category C - These settlements are dispersed in character. Due to their low density and small number of dwellings, these 6 villages (Brampton Ash, Dingley, Orton, Pipewell, Glendon and Thorpe Underwood) are viewed as scattered development in the open countryside. This means that these settlements are not defined by a village boundary; therefore this designation is the most appropriate for these villages within the rural area of Kettering Borough. This approach also means that because of the size of these settlements and limited range of facilities, there are no allocations and therefore no proposed growth in these villages, in order to maintain their scattered village designation and status. Typically, these villages have limited accessibility to local facilities and employment; new development in these locations would not be considered as sustainable development. Development in these locations would also require the need to travel for almost all purposes, which has the potential to have a detrimental effect on the setting and character of these settlements.
- 2.8 Maps of village facilities for each settlement are provided in Appendix 1. These maps are dated to reflect the snapshot in time they relate to.

Table 1: Summary of Settlement Facilities by Settlement

Table 1: Gamma							lity Ty							
Settlement Name	Church	Public House	Community Building	Opticians	Dentist	Doctors	Restaurant/Café	Retail Shop	Hot Food Takeaway	School / Nursery	Business Units	Hotel / Bed and Breakfast	ATM / banking	Total Number of Facilities for each Settleme nt
Village Category:														
Ashley	1	1	1	0	0	0	0	1	0	0	0	0	0	4
Braybrooke	1	1	1	0	0	0	0	0	0	0	0	0	0	3
Broughton	2	2	1	0	0	0	0	4	2	1	2	0	0	14
Cranford	2	1	1	0	0	0	1	0	0	1	0	0	0	6
Geddington	2	3	3	0	0	0	1	2	0	1	0	0	0	12
Great Cransley	1	1	1	0	0	0	0	0	0	0	0	1	0	4
Harrington	1	1	1	0	0	0	0	0	0	0	0	1	0	4
Loddington	1	1	1	0	0	0	0	1	0	1	0	0	0	5
Mawsley	0	0	1	1	1	1	2	2	0	2	2	0	1	13
Pytchley	1	1	1	0	0	0	0	0	0	1	0	0	0	4
Rushton	1	1	1	0	0	0	0	0	0	1	2	1	0	7
Stoke Albany	1	1	1	0	0	0	0	0	0	0	0	0	0	3
Sutton Bassett	1	1	0	0	0	0	0	0	0	0	0	0	0	2
Thorpe Malsor	1	1	1	0	0	0	0	0	0	0	0	0	0	3
Weston By														
Welland	1	1	0	0	0	0	0	0	0	0	0	0	0	2
Wilbarston	1	1	1	0	0	0	0	1	0	1	0	0	0	5
Village Category: B														
Grafton														
Underwood	1	0	1	0	0	0	1	0	0	0	0	0	0	3
Little Oakley	1	0	1	0	0	0	0	0	0	0	0	0	0	2
Newton	0	0	1	0	0	0	1	1	0	0	0	0	0	3
Warkton	1	0	1	0	0	0	0	1	0	0	0	0	0	3
Weekley	1	1	0	0	0	0	1	0	0	0	0	0	0	3
Village Category: C														
Brampton Ash	1	0	0	0	0	0	0	0	0	0	0	0	0	1
Dingley	1	0	1	0	0	0	0	0	0	0	0	0	0	2
Glendon	0	0	0	0	0	0	0	0	0	0	0	0	0	0
Orton	0	0	0	0	0	0	0	0	0	0	0	0	0	0
Pipewell	1	0	0	0	0	0	0	0	0	0	0	0	0	1
Thorpe Underwood	0	0	0	0	0	0	0	0	0	0	0	0	0	0
Officer WOOd	U	U	U	U	U	U	U	U	U	U	U	U	U	U

3.0 Summary of all community facilities at a settlement level.

3.1 Category A Villages

Table 2: Ashley

<u>Facility</u>	<u>Name</u>
Church	- St. Marys Church
Public House	- The George
Community Building	- Ashley Village Hall
Retail	- Ashley Farm Shop

Table 3: Braybrooke

<u>Facility</u>	<u>Name</u>
Church	- All Saints Church
Public House	- The Swan Inn
Community Building	- Braybrooke Village
	Hall

Table 4: Broughton

<u>Facility</u>	Name_	
Church	- St. Andrews Church;	
	- Broughton Baptist Church).	
Public House	- Red Lion Inn;	
	- Broughton Working Mens Club.	
Community Building	- Broughton Village Hall	
Retail	- Co-Operative Village Store and Post Office*;	
	- AM2PM;	
	- Premier Corner Shop;	
	- Strands [hair dressers].	
Hot Food Takeaway	- Broughton fish and chips;	
	- Far East.	
School / Nursery	- Broughton Primary School	
Business Unit	- Price Automotive Services Ltd;	
	- George James and Sons [Blacksmiths].	

^{*}Broughton Post Office has limited services (no banking or foreign currency)

Table 5: Cranford

<u>Facility</u>	<u>Name</u>	
Church	- St John's Church;	
	- St Andrews Church.	
Public House	- The Red Lion	
Community Building	- Cranford Village Hall	
Restaurant / Cafe	- The Old Forge Tea Room	
School / Nursery	- Cranford C of E Primary School	

Table 6: Geddington

<u>Facility</u>	<u>Name</u>	
Church	- United Reformed Church;	
	- St Mary Magdalene's Church.	
Public House	- The White Lion;	
	- The White Hart;	
	- The Star Inn.	
Community Building	- Geddington Village Hall;	
	- Geddington and Newton Bowls Club.	
	- Geddington Youth Centre*	

Retail	- Askews [Hair Dressers]; - Geddington Post Office**.
School / Nursery	- Geddington Primary School.
Restaurant / Café	- A Country Garden Restaurant and Tea Room.

^{*}Geddington Youth Centre is located outside of the settlement boundary, but provides a community facility/service;

Table 7:Great Cransley

<u>Facility</u>	<u>Name</u>
Church	- St. Andrews C of E Church
Public House	- The Three Cranes
Community	- Great Cransley Village Hall
Building	
Hotel / Bed and	- The Country House Hotel
Breakfast	

Table 8: Harrington

<u>Facility</u>	<u>Name</u>		
Church	- St. Peter and St Pauls		
	Church]*		
Public House	- Tollemarche Arms		
Community	- Harrington Village Hall		
Building			
Hotel / Bed	- Church Farm Lodge		
and Breakfast			

^{*} Church is located outside of settlement boundary, but provides a community facility/service.

Table 9: Loddington

<u>Facility</u>	<u>Name</u>	
Church	- St. Leonards Church	
Public House	- The Hare	
Community Building	- Loddington Village Hall.	
Retail	- Village Shop [and part-time Post Office]	
School / Nursery	- Loddington C of E Primary School	

Table 10: Mawsley

<u>Facility</u>	<u>Name</u>
Community Building	- The Centre (includes Baby / Toddler Group, Touch Rugby Club,
	Gardening for All, Bumps and Buggies, Short Mat Bowls Club, Karate,
	Pilates, Dance Factory, Rainbows, Music Makers, Line Dancing, Kick
	Boxing, WI, Community Choir, Cards and Cake, Mawsley Church).
Retail	- One Stop Shop;
	- Idolz Hair Beautique.
School / Nursery	- Mawsley Community School;
	- Day Nursery.
Restaurant / Cafe	- Café No.9;
	- India 2 Mawsley.
Doctors / Health Clinic	- Mawsley Medical Centre
Opticians	- Mawsley Opticians
Dentist	- Mawsley Dental Clinic
Business Unit	- Beauty Parlour [Blush Beauty];
	- Mawpix Photographers.
ATM	- Royal Bank of Scotland.

^{**}Geddington Post Office includes current account servicing and foreign currency.

Table 11: Pytchley

<u>Facility</u>	<u>Name</u>
Church	- All Saints Church
Public House	- Overstone Arms
School / Nursery	- Pytchley Endowed C of E Primary School
Community Building	- Pytchley Village Hall

Table 12: Rushton

<u>Facility</u>	Name_
Church	- All Saints Church
Public House	- The Thornhill Arms
School / Nursery	- Rushton Primary School
Community Building	- Rushton Village Hall and part-time Post Office*
Business Unit	- Stable Yard [Health Spa];
	- Homefield Grange Retreat [Health Spa Hotel].
Hotel / Bed and Breakfast	- Rushton Hall Hotel

^{*}Rushton Post Office has limited services and (no banking or foreign currency).

Table 13: Stoke Albany

<u>Facility</u>	<u>Name</u>
Church	- St. Botolphs Church
Public House	- White Horse Inn
Community Building	- Stoke Albany
	Village Hall

Table 14: Sutton Bassett

<u>Facility</u>	<u>Name</u>
Church	- All Saints Church
Public House	- The Queens Head Inn

Table 15: Thorpe Malsor

<u>Facility</u>	<u>Name</u>
Church	- All Saints Church
Public House	- Thorpe Malsor Social Club
Community	- Thorpe Malsor Village Hall
Building	

Table 16: Weston by Welland

<u>Facility</u>	<u>Name</u>
Church	- St. Marys Church
Public House	- The Wheel and Compass

Table 17: Wilbarston

<u>Facility</u>	<u>Name</u>
Church	- All Saints Church
Public House	- The Fox Inn
Retail	- Village Shop and Post Office*
School / Nursery	- Wilbarston C of E Primary School
Community Building	- Wilbarston Village Hall

^{*}Wilbarston Post Office includes current account servicing and foreign currency.

3.2 Category B Villages

Table 18: Grafton Underwood

<u>Facility</u>	<u>Name</u>
Church	- St. James Church
Community	- Grafton Underwood
Building	Village Hall
Restaurant / Cafe	- Sage and Brooke

Table 19: Little Oakley

<u>Facility</u>	<u>Name</u>
Church	- St. Peters Church
Community Building	- Little Oakley Village Hall

Table 20: Newton

<u>Facility</u>	<u>Name</u>
Community	- Newton Field Centre
Building	
Retail	- Dovecote Farm Shop
Restaurant / Cafe	- Dovecote Farm

Table 22: Weekley

<u>Facility</u>	<u>Name</u>
Church	- St. Marys Church
Public House	- Montagu Club
Restaurant / Cafe	- Jessica's Teashop

Table 21: Warkton

<u>Facility</u>	<u>Name</u>
Church	- St. Edmunds Church
Community Building	- Warkton Village Hall
	and part-time Post
	Office*
Retail	- Unit 1 Moorfield
	Farm (Incredible
	Bakery Company)

^{*}Warkton Post Office includes current account servicing and foreign currency.

3.3 Category C Villages

Table 23: Brampton Ash

<u>Facility</u>	<u>Name</u>
Church	- St. Marys Church

Table 24: Dingley

<u>Facility</u>	<u>Name</u>
Church	- All Saints Church
Community Building	- Dingley Village Hall

Table 25: Pipewell

<u>Facility</u>	<u>Name</u>
Church	- Abbey Church of St.
	Mary

Table 26: Orton

Although the settlement is occupied by the Orton Trust Stonemasons (occupying former church and separate building), this does not provide a community service. As a result, the settlement has no facilities available to serve it.

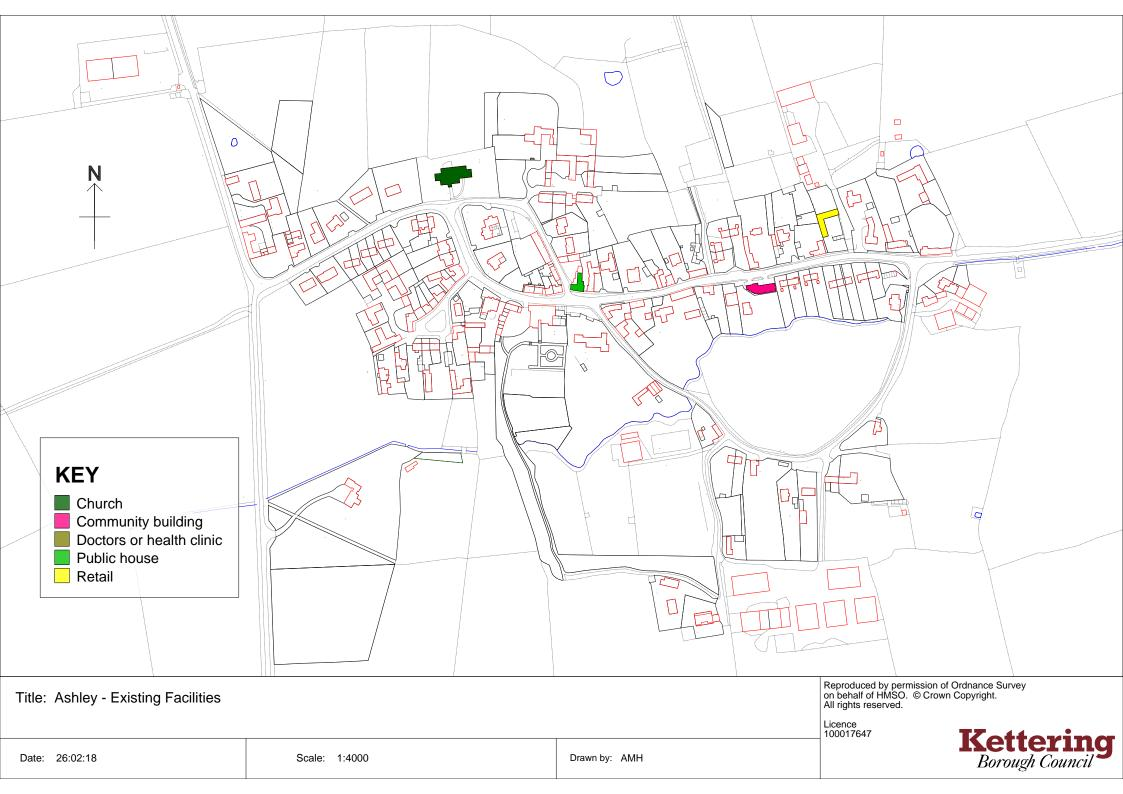
Table 27: Glendon

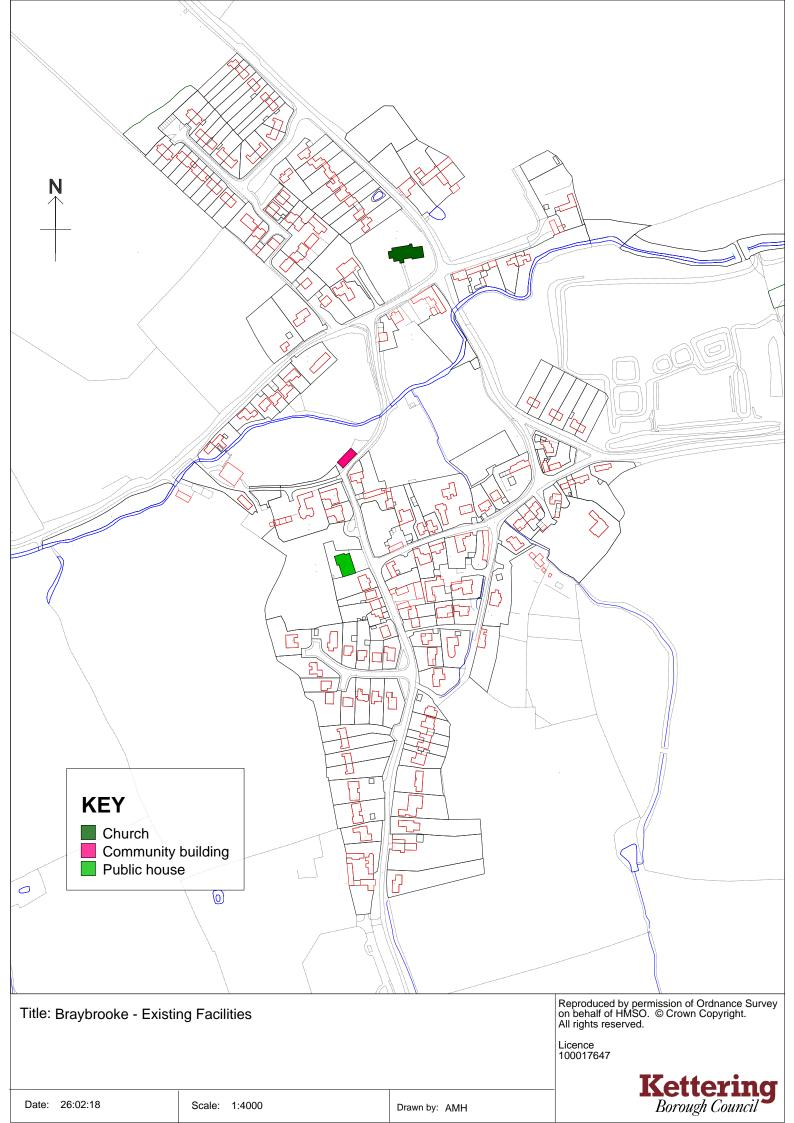
No facilities serve this settlement.

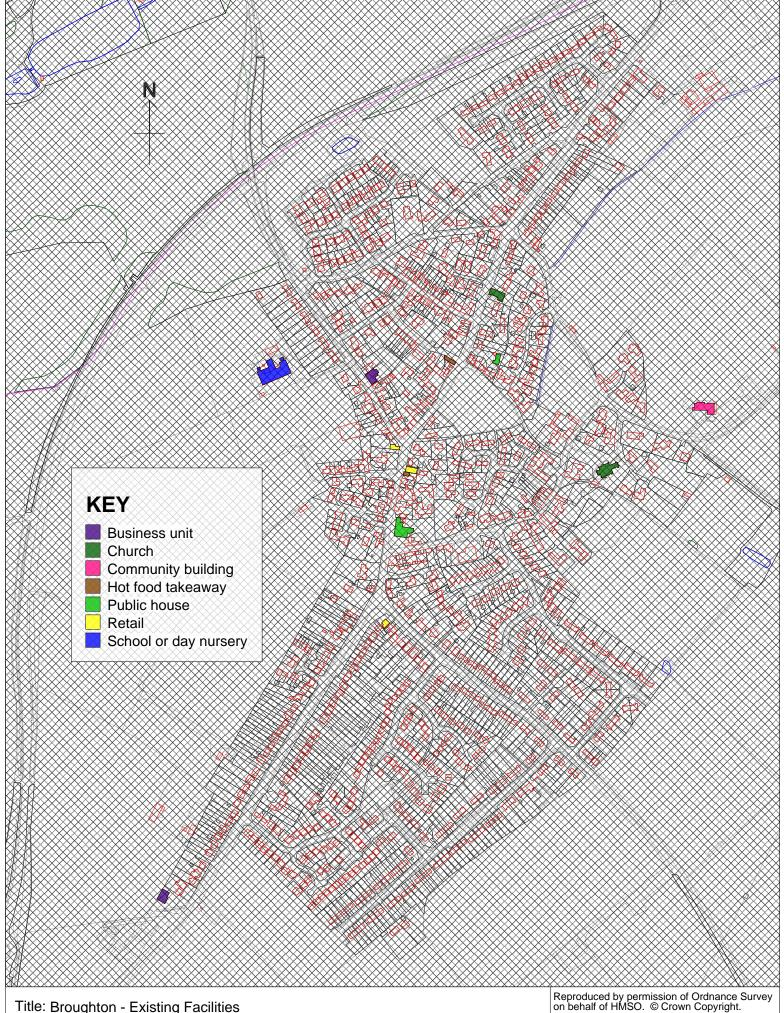
Table 28: Thorpe Underwood

No facilities serve this settlement.

Appendix 1





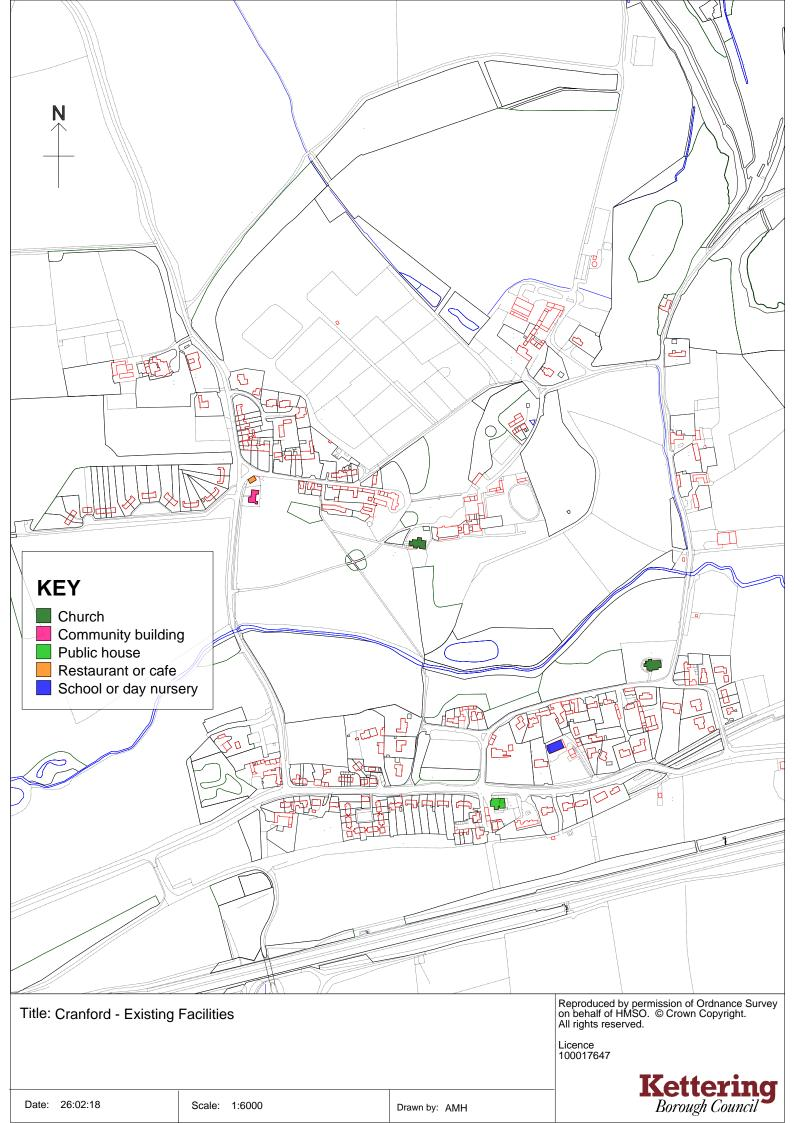


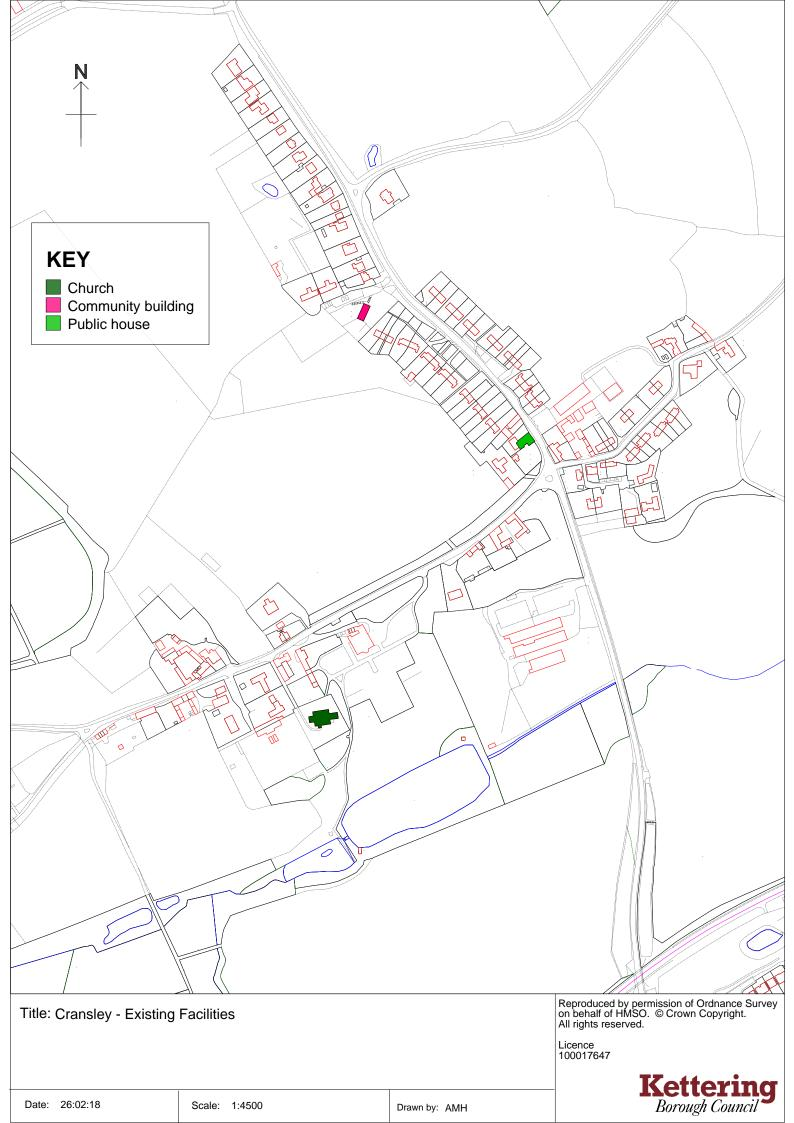
Title: Broughton - Existing Facilities

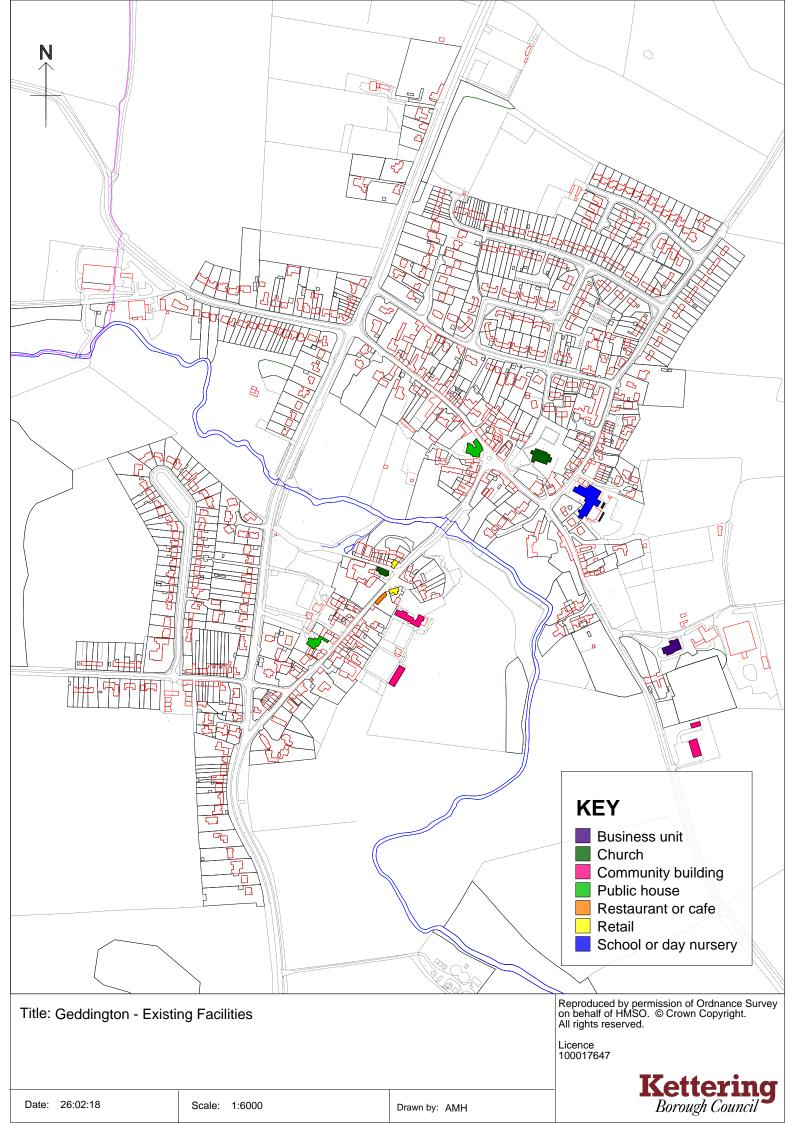
Reproduced by permission of Ordnance Survey on behalf of HMSO. © Crown Copyright. All rights reserved.

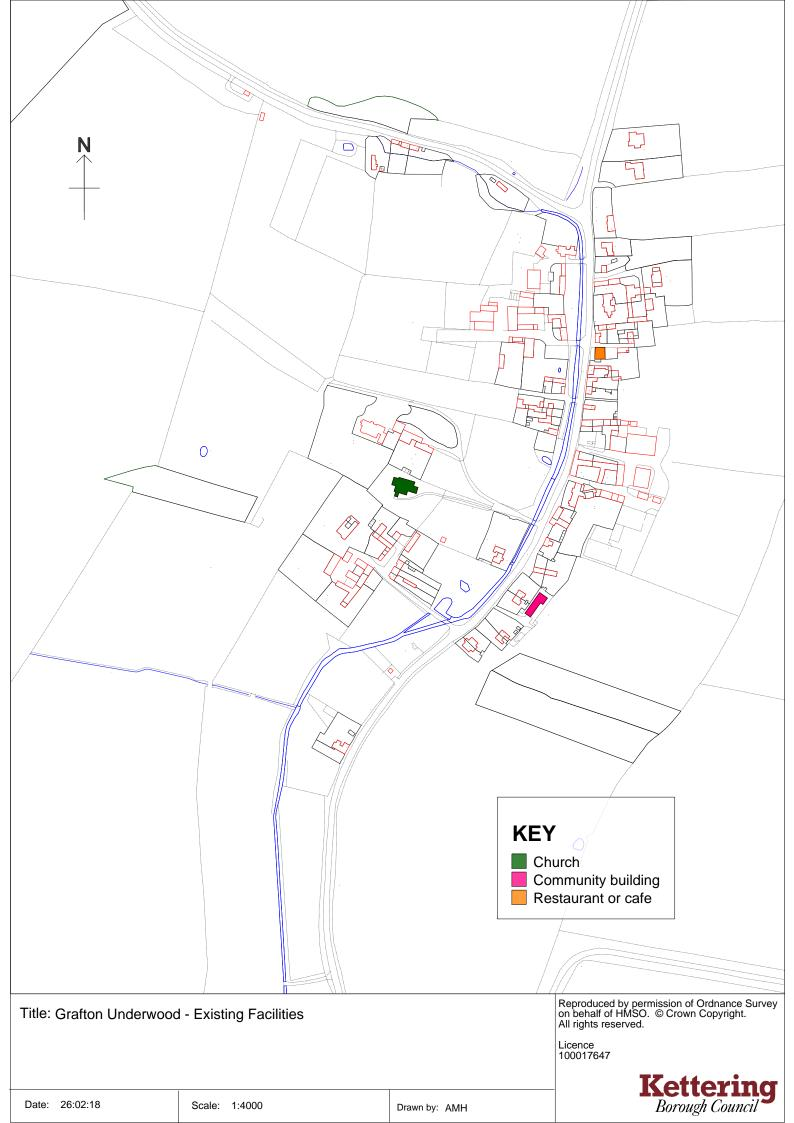
Licence 100017647

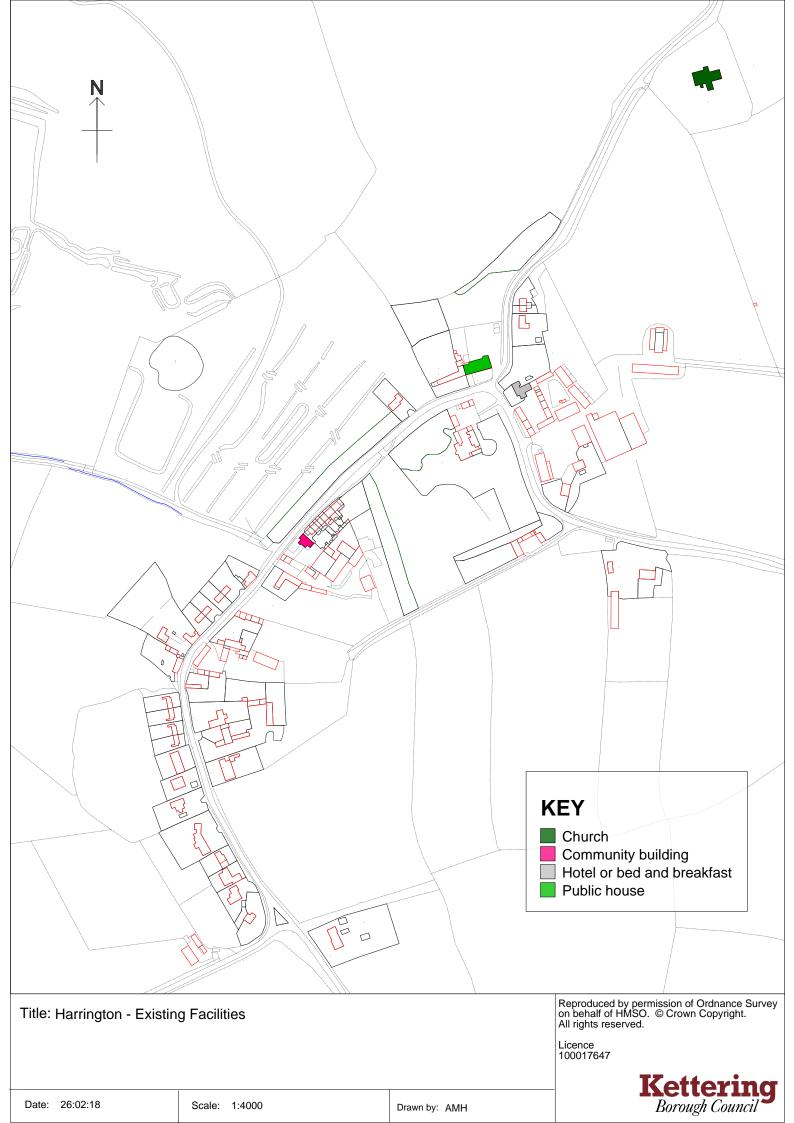


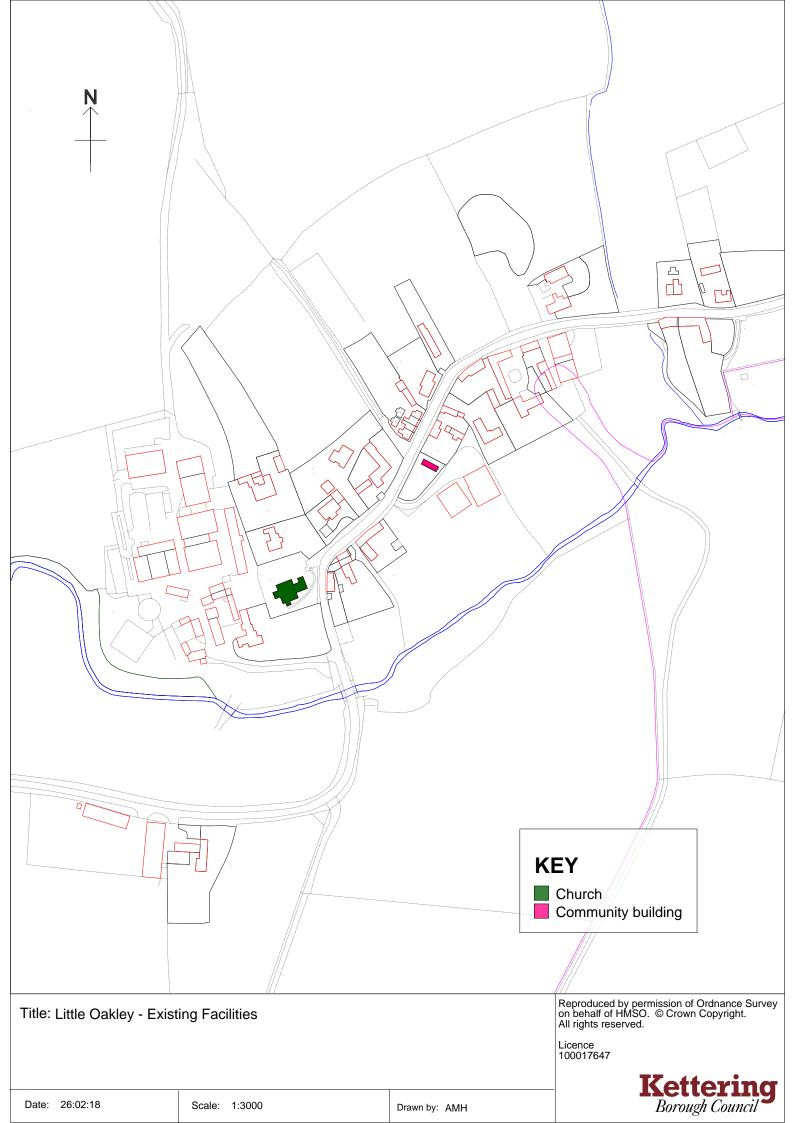


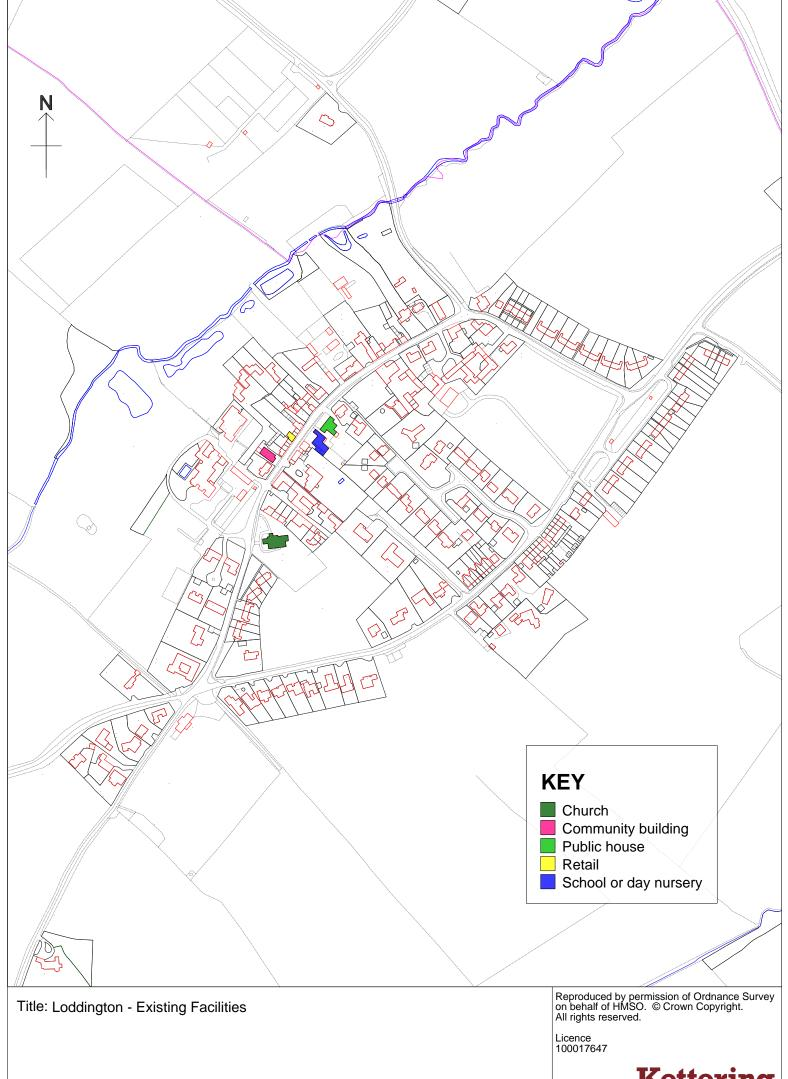












Date: 26:02:18 Scale: 1:4500 Drawn by: AMH

Kettering
Borough Council

